Stream Corridor Assessment & Tree Planting

Jon Bowman

Forest Conservation & Landscape Specialist


Carroll County Resource Management

What's wrong with our streams?





What are the objectives of the SCA?



- Provide list of observable environmental problems within a stream and along its corridors.
- Provide sufficient data for each problem to determine severity and correctability.
- Prioritize restoration efforts based on information collected for each impairment.

Potential Impairments

Erosion

Channel Alteration

Inadequate Buffer

Trash Dumps

Exposed Pipes and Pipe Outfalls

Fish Blockages

Unusual Conditions

In-Stream Construction



Not Carroll

County

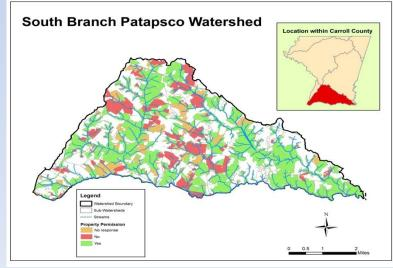




Stream Corridor Assessments

Watersheds Assessed					
8-Digit Watershed	Major Basin	Miles Assessed	Total Miles	% Assessed	Year Assessed
Prettyboy	Gunpowder	80	97	82%	2011
Liberty	Patapsco	255	458	56%	2012
South Branch Patapsco	Patapsco	156	218	72%	2013
Lower N. Branch Patapsco	Patapsco	6	6	100%	2014
Lower Monocacy	Monocacy/ Potomac	10	23	43%	2014
Conewago Creek	Susquehanna	11	18	61%	2014
Upper Monocacy	Monocacy/ Potomac	71	128	55%	2015
Double Pipe	Monocacy/ Potomac	266	514	52%	2016
Loch Raven	Gunpowder	2	3	66%	2016
Total:		786	1,464	54%	

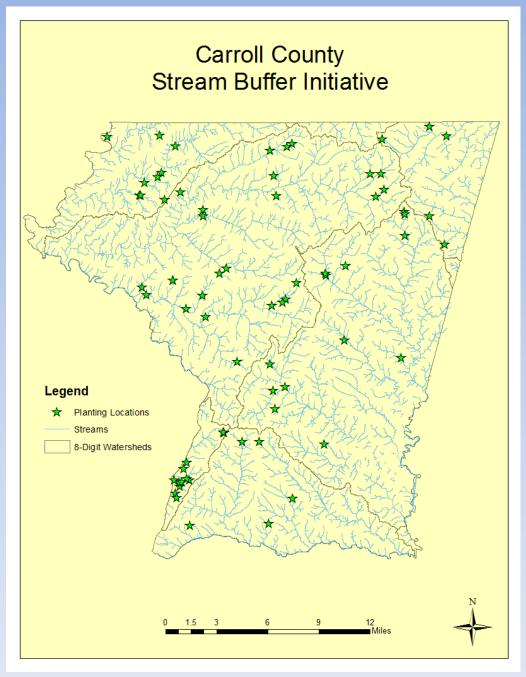




Stream Buffer Initiative







The process of planting a stream buffer



- Planning- a planting plan is created showing planting area, number and species of trees
- Bidding- project is advertised to planting contractors through a competitive bid process
- Implementation- planting area is prepared, trees planted, shelters installed, trees mulched
- Maintenance!!!- mow between rows, trim or spray around base of trees, reset shelters as needed, monitor for any problems

Why plant stream buffers?

- Absorb nutrients
- Capture sediment
- Manage storm water
- Stabilize stream banks

Manor

- Feed the aquatic system
- Cool stream temperature
- Improve habitat

