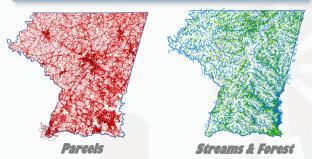
Carroll County Land & Resource Management

As of October 1, 2022

Fission

To maintain, develop, and implement programs in an efficient and effective manner related to development review, zoning, resource management, geographic information systems, and agricultural land preservation through the administration of plans, initiatives, programs, implementation measures, and code enforcement that ensures the continued protection and use of the natural and built environment by the citizens of Carroll County.



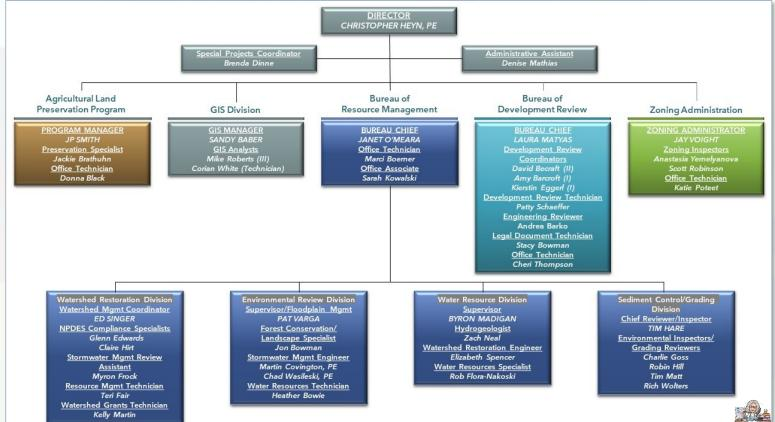
Department Responsibility Highlights

• Administer programs to preserve agricultural land and other land with conservation value

- Coordinate staff and Planning Commission review process for land development, including adequacy of public facilities and services
- Protect and manage natural resources
- Review and enforce implementation of County codes
- Facilitate and/or support numerous boards, commissions, and committees

Administration Responsibility Highlights

- Department administration
- Coordination of special projects, policy/legislation evaluation and drafting, inter-bureau/agency/department coordination
- Geographic Information Systems (GIS) data development, maintenance, analysis, and support
- Direct oversight for implementation and compliance with County's National Pollutant Discharge Elimination System (NPDES) Municipal Separate Storm Sewer System (MS4) Permit (stormwater)
- Support and facilitate Environmental Advisory Council (EAC) and Water Resources Coordination Council (WRCC)



Budged

OPERATING BUDGET & STAFF		
Bureau/Agency/Dept.	FY22	Staff
Administration*	\$ 697,280	9
Bureau of Development Review	\$ 469,720	8
Bureau of Resource Management**	\$ 4,243,180	23
Zoning Administration	\$ 239,000	4
Total	\$ 5,649,180	44


*Agricultural Land Preservation Program captured in Administration budget **Resource Management operating budget includes payment of debt service on construction bonds.

COMMUNITY INVESTMENT PLAN (CIP)	
	FY22
Agricultural Land Preservation	\$6,227,060
Stormwater Facility Renovation	\$300,000
Watershed Assessment and Improvement	\$3,406,527
Total	\$9,933,587

Social Media Carroll Environment Scan Me Websites **Protecting Carroll** LRM Country Waters Mabaika www.carrollcountymd.gov/ www.carrollcountymd.gov government/directory/land /government/directory/ -resource-management/ land-resourceprotecting-carroll-countymanagement/

Me





Boards & Commissions

Supported by LRM Staff



Agricultural Land **Preservation Advisory Board** Contact: JP Smith

smith@carrollcountymd.gov Reviews and approves applications to each of the easement acquisition programs under advice of Program Manager www.carrollcountymd.gov/government/ boards-commissions/agriculturalpreservation-advisory-board/



Environmental Advisory Council (EAC) Contact: Brenda Dinne <u> AC@carrollcountymd.gov</u>

Works cooperatively with LRM and DPW staff to research environmental policy issues, advises the BCC, and fosters environmental education www.carrollcountymd.gov/EAC

Monocacy River Board (MRB)

Contact: Byron Madigan bmadigan@carrollcountymd.gov Advocates for Monocacy River, its watershed, and the varied resources contained within, as well as developed and implements Monocacy Scenic River Management Plan

www.carrollcountymd.gov/government/ boards-commissions/carroll-countymonocacy-river-board/

Water Resource **Coordination Council** (WRCC)

Contact: Brenda Dinne bdinne@carrollcountymd.gov

Cooperatively problem solves and discusses critical water resource management issues facing County and municipalities, including implementation of joint NPDES MS4 permit www.carrollcountymd.gov/government/ boards-commissions/water-resourcecoordination-council/

Cont@ct Us

Director—Christopher Heyn, PE

- → Administrative Assistant—Denise Mathias
- → Special Projects Coordinator—Brenda Dinne
- → Ag Pres Program Manager—JP Smith
- → GIS Manager—Sandy Baber

Phone:	410-386-2949
Email:	LRM@carrollcountymd.gov

Website: www.carrollcountymd.gov/ government/directory/landresource-management/