

Transportation Master Plan Chapter 6

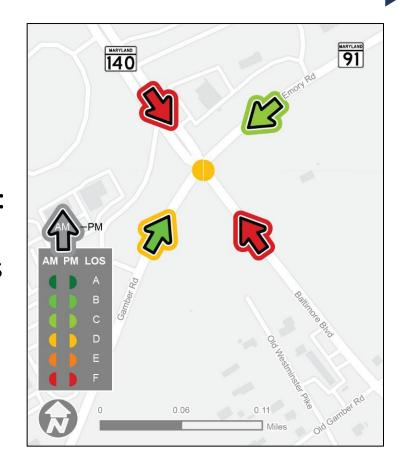
Planned Roadway Projects in Finksburg



Profile of Finksburg

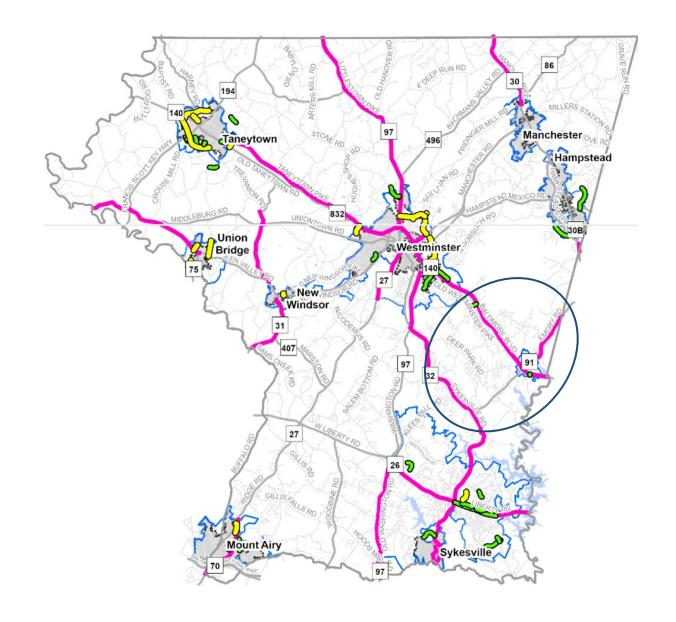
- Residents commute to:
 - Baltimore County and City
 - Westminster
 - Howard County
- Workers commute from:
 - within the subarea
 - Westminster
 - Baltimore County
- Low overall growth rate

• MD 140/91: congestion and crashes

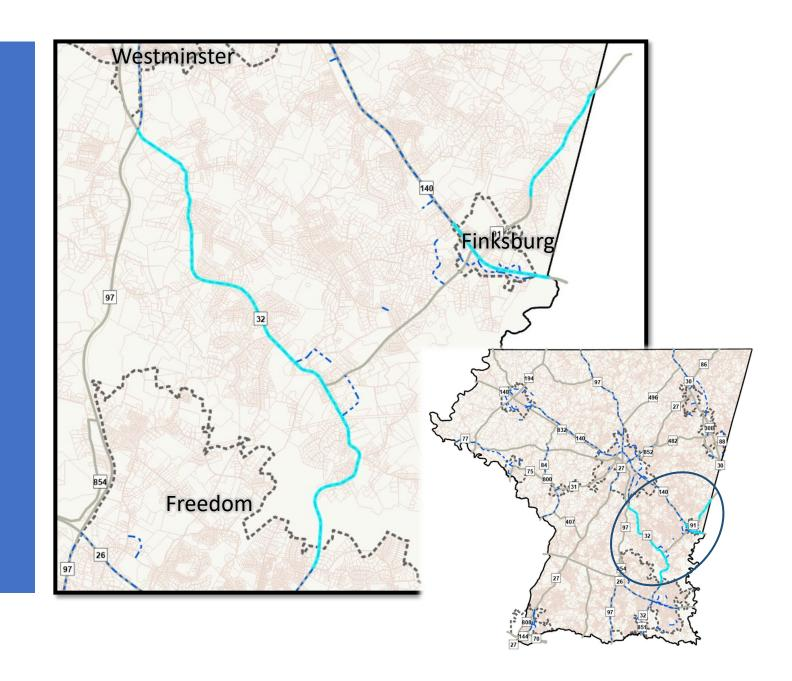


Roads Included

- <u>3</u> Maryland State Highway Projects
- <u>O Planned Major Streets</u> (County and Municipal)
- <u>2</u> Planned Neighborhood Connections (County and Municipal)

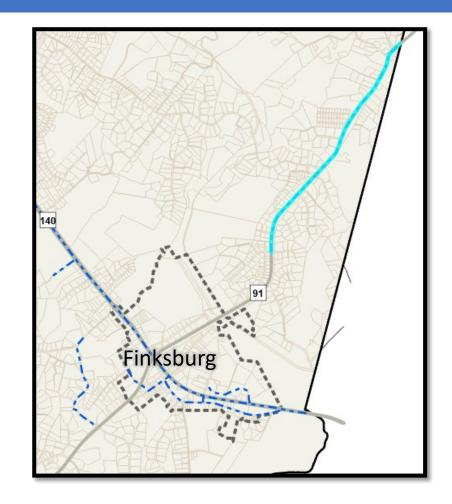


3 Maryland State Highway Projects



MD 91 (Emory Road)

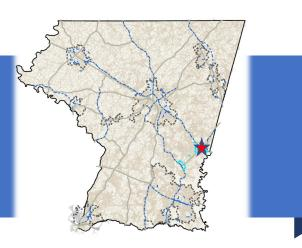




North of MD 140 to Baltimore County line

- Major collector
- 1.9 miles
- 2 lane reconstruction
- This project has <u>not</u> been identified as a priority for the County

MD 140 (Baltimore Boulevard)





Baltimore County line to west of MD 91

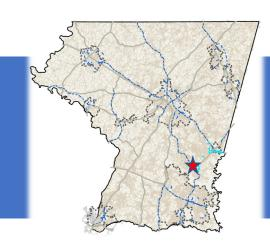
- Principal Arterial
- 1.4 miles
- Divided highway reconstruct with access controls and an interchange at MD 91
- MPPI from Ch. 5
- This project <u>has</u> been identified as a priority for the County, included in
 - BRTB's Long Range Transportation Plan
 - Carroll County's FY23 CTP Priority Letter
- Design is funded for MD 91/MD 140 "jughandle"

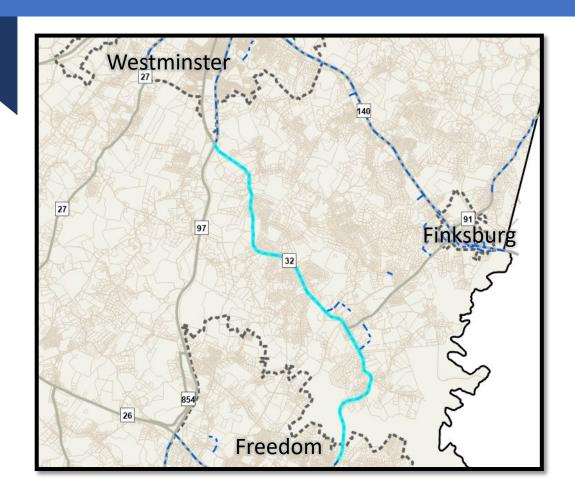
MD 140 (Baltimore Boulevard) cont.





MD 32 (Sykesville Road)



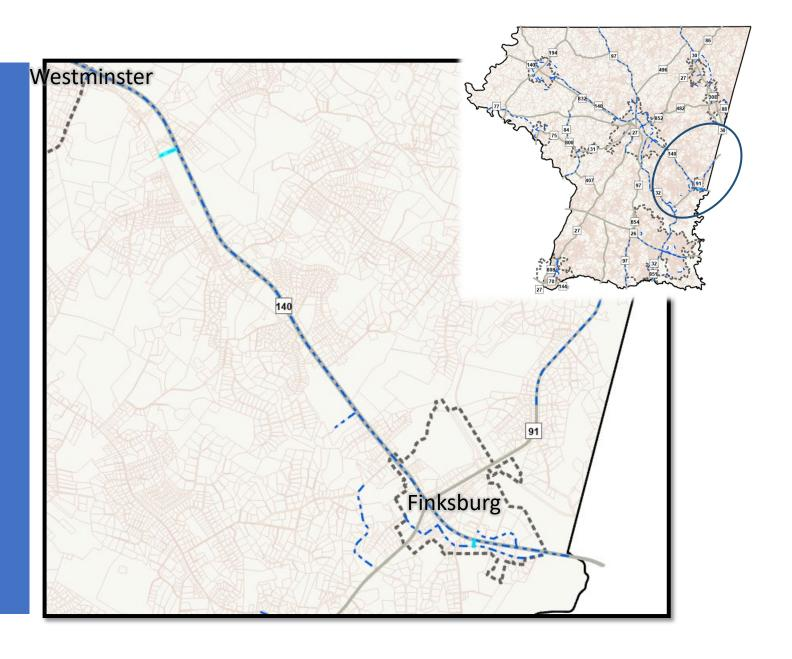


Pine Knob Road to MD 97

- Minor collector, major collector, minor arterial, principal arterial
- 8.9 miles
- 2 lane reconstruct
- This project has <u>not</u> been identified as a priority for the County

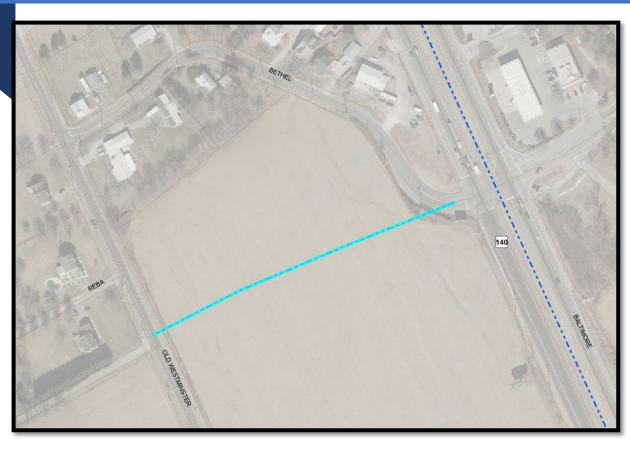
O Planned Major Streets (PMS) (County and Municipal)

2 PlannedNeighborhoodConnections (PNC)(County and Municipal)



Bethel Road Realignment



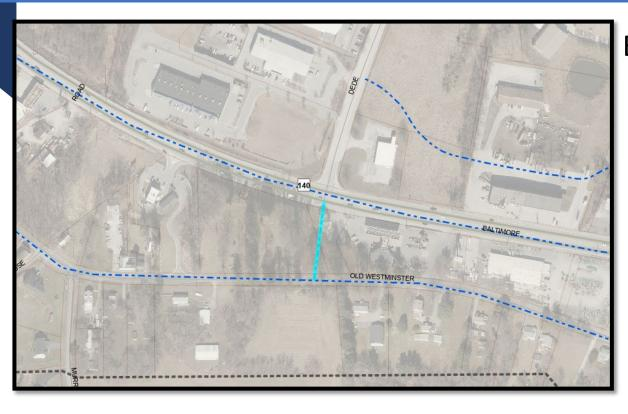


Realignment of Bethel Road

- Minor Collector Rural
- 738 Feet (.14 mile)
- From MD 140 to Old Westminster Pike
- Provide better geometry and straighten a sharp curve

Dede Road Extended

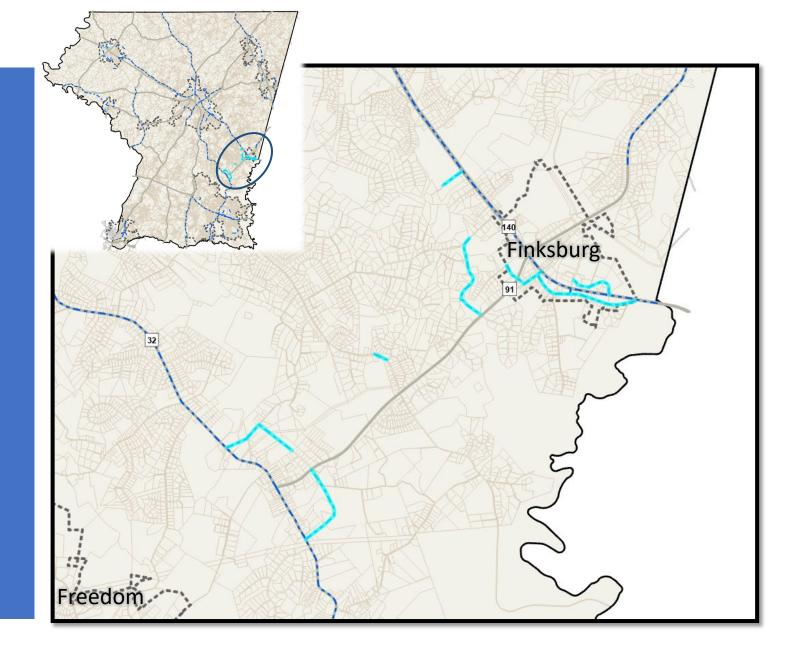




Extension of Dede Road

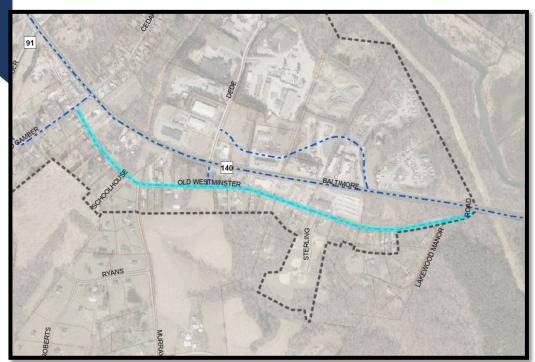
- 262 Feet (.05 mile)
- Minor Collector Urban
- From MD 140 to Old Westminster Pike
- MPPI from Ch. 5
- Improve traffic circulation and redundancy in the network
- Provide access to the properties along the south side of MD 140

9 Roads
Recommended
to be
Eliminated
from the Plan



Old Westminster Pike Improvements

Deer Park Road Realignment



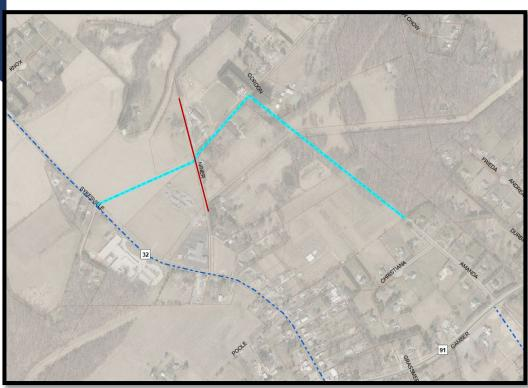
Reason for Removal: not a Planned
 Major Street; upgrade of existing road



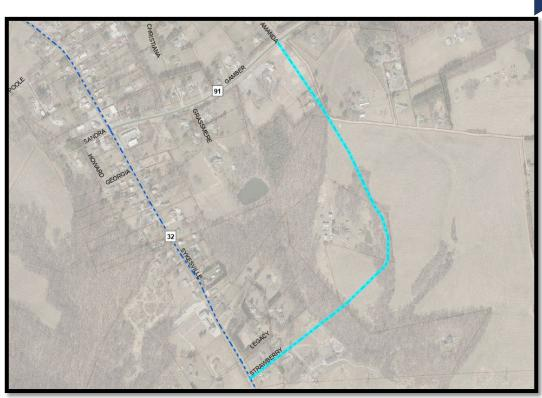
• Reason for Removal: ROW not available

Gamber Bypass North Niner Road Relocated

Gamber Bypass South



• Reason for Removal: no longer feasible



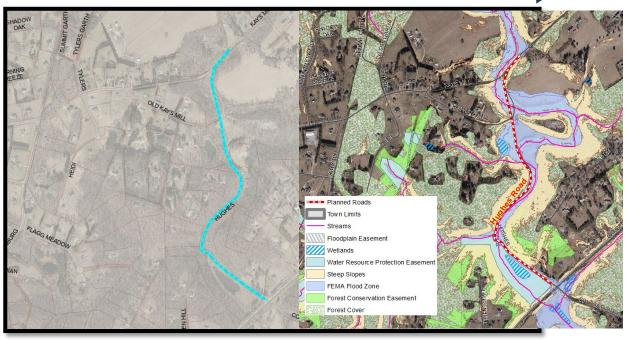
Reason for Removal: no longer feasible

Hillendale Orchard Access Road

Hughes Road



Reason for Removal: access management issues



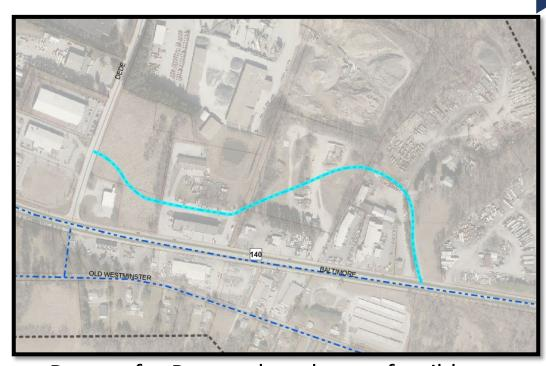
• Reason for Removal: no longer feasible

Old Gamber Road/Bloom Road

Walnut Park Internal Circulation Road



Reason for Removal: removed in 2013 FCP



• Reason for Removal: no longer feasible

Consistency with 2013 Finksburg Corridor Plan

2013 Finksburg Corridor Plan

TMP Recommended Road Project

- Dede Road ----- YES
- Walnut Park InternalCirculation Road-----NO
- Old Westminster PikeImprovements ----- NO

