June 2023



| PLANNING | ANNUAL | REPORT | 2022

Carroll County
Department of Planning

This 2022 Planning Annual Report was submitted by the Carroll County Planning & Zoning Commission in accordance with the Md. LAND USE Code Ann. § 1-207 (Annual Report-In general) and § 1-208 (Annual Report-Measures and Indicators).

ACCESSIBILITY NOTICE: The Americans with Disabilities Act applies to the Carroll County Government and its programs, services, activities, and facilities. Anyone requiring an auxiliary aid or service for effective communication or who has a complaint should contact The Department of Citizen Services, 410.386.3600 or 1.888.302.8978 or MD Relay 7-1-1/1.800.735.2258 as soon as possible but no later than 72 hours before the scheduled event.

Janice R. Kirkner, Chair
Michael Kane, Vice Chair
Peter Lester
Matthew Hoff
Steven Smith
Ralph Robertson
Richard J. Soisson, Alternate
Tom Gordon, III, Ex-officio
Christopher Heyn, P.E., Secretary



Planning & Zoning Commission
Carroll County Government
225 North Center Street
Westminster, Maryland 21 157
410-386-5145
1-888-302-8978
MD Relay service 7-1-1/800-735-2258

2022 Planning Annual Report

June 20, 2023

The Carroll County Planning and Zoning hereby Certifies and Adopts the *2022 Planning Annual Report* as it pertains to the County in accordance with the Land Use Article § 1-207 of the Annotated Code of Maryland.

Janice R. Kirkner, Chair

Carroll County Planning and Zoning Commission

Christopher Heyn, P.E. Secretary

Carroll County Planning and Zoning Commission

6-20-2023

Table of Contents

2022 Development at-a-glance	2
New Plans Adopted & Plan Amendments Adopted	3
Carroll County Water & Sewer Master Plan	3
Map 1: Town of Manchester Water Service Area	5
Map 2: City of Westminster Water Service Area	
Map 3: Town of Union Bridge Water Service Area	7
Map 4: Freedom Area Sewer Service Area	8
Map 5: Town of Manchester Sewer Service Area	9
Map 6: Town of Hampstead Sewer Service Area	
Map 7: Town of Union Bridge Sewer Service Area	
Map 8: 2022 Countywide Water Master Plan	
Map 9: 2022 Countywide Sewer Master Plan	13
Subdivisions and Site Plans Approved	14
County Subdivisions and Site Plans Approved	14
Residential	14
Non-Residential	
Municipal Subdivisions and Site Plans Approved	16
Residential	
Non-Residential	
Map 10: Subdivisions and Site Plans Approved	18
Zoning Map Amendments	19
Annexations	19
Rezonings	20
Map 11: Annexations & Rezonings	21
Zoning Text Amendments	22
Amendments to Priority Funding Area Boundaries	25
Schools	25
Roads	26
APFO Restrictions	27
Parks	27
Consistency of Development Changes	
New Units	33
Residential Dwelling Units by Priority Funding Area (PFA)	
Residential Dwelling Units by MGA & DGA	
Non-Residential Units by PFA & MGA / DGA	
Recorded Lots	
Map 12: Recorded Lots	37

Building Permits Issued	38
Map 13: Building Permits Issued	39
Use & Occupancy (U&O) Certificates Issued	40
U&O Certificates by Election District & Municipality	
New U&O Certificates by PFA & DGA	41
Map 14: New U&O's Issued	
Net Density of New Development	43
Net Residential Density & Floor Area Ratio (FAR)	43
Development Capacity Analysis (Buildable Land Inventory)	44
Residential Development Capacity	44
Map 15: Buildable Land Inventory (Residential)	
Non-residential Development Capacity	47
Map 16: Buildable Land Inventory (Non-Residential)	48
Agricultural Land Preservation	49
Map 17: Land Preservation Easements	
Non-Agricultural Land Preservation	51
Floodplain Easements	51
Forest Conservation Easements	
Water Resource Easements	51
Local Land Use Goal	52
State Land Use Goal: Land Use Article (2009)	
Local Land Use Goal: Requirement & Purpose	52
Appendices (Certification Letters w/reports) 54	
Town of Hampstead Certification Letter	54
Town of Hampstead Report	
Town of Manchester Certification Letter	
Town of Manchester Report	57
Town of Mount Airy Certification Letter	
Town of Mount Airy Report	59
Town of New Windsor Certification Letter	60
Town of New Windsor Report	61
Town of Sykesville Certification Letter	
Town of Sykesville Report	
Town of Taneytown Certification Letter	64
Town of Taneytown Report	65
Town of Union Bridge Certification Letter	66
Town of Union Bridge Report	
Town of Westminster Certification Letter	
Town of Westminster Report	

Acknowledgements

County Staff

Carroll County Department of Planning:

Lynda Eisenberg, Director

Mary Lane, Planning Manager

Kathleen Comber

Tiffany Fossett

Andrew Gray

Abigail Rogers

Clare Stewart

Price Wagoner

Hannah Weber

Department of Land & Resource Management:

Bureau of Development Review

Laura Matyas, Bureau Chief, Development

Review

Kierstin Eggerl, Development Review

Coordinator

Bureau of Resource Management

Patrick Varga, Environmental Review Supervisor

GIS

Sandra Baber, GIS Manager

Michael Roberts, GIS Analyst III

Carroll County Public Schools:

William Caine, Facilities Planner

Department of Public Works:

Alex Ganson, Project Engineer

Department of Recreation & Parks:

Jeffrey Degitz, Director

Department of Technology Services:

Scott Markle, Senior Programmer/Analyst

Sara Condon, Programmer

Agricultural Land Preservation:

J.P. Smith, Agricultural Preservation Manager

Donna L. Black, Office Technician

Municipal Staff

Town of Hampstead:

Tammi Ledley, Town Manager

Jim Roark, Assistant Zoning Administrator

Town of Manchester:

Michelle Wilder, Zoning Administrator

Town of Mount Airy:

David Warrington, Town Administrator

John Breeding, Director of Planning and Zoning

Debra Clinton, Planning & Zoning Review

Coordinator

Town of New Windsor:

Gary P. Dye, Jr., Town Manager

Dana Mangus, Clerk/Treasurer

Town of Sykesville:

Joe Cosentini, Town Manager

Jana Antrobus, Development Coordinator

Kevin Rubenstein, Town Planner

City of Taneytown:

Jim Wieprecht, City Manager

Darryl Hale, Planning and Zoning Director

Town of Union Bridge:

Dawn Metcalf, Town Clerk

Ned Cueman, Town Consultant

City of Westminster:

Mark Depo, Director of Community Planning &

Development

Andrea Gerhard, Comprehensive Planner

Introduction

Among the many responsibilities of a planning commission is the preparation of an annual report that catalogs development and planning information for the previous calendar year. The annual report is required under the Land Use Article (§1-207 and §1-208) of the Annotated Code of Maryland.

Through a series of tables and maps, each annual report describes the type, location, and stage of development that occurred during the previous calendar year. The information reported includes changes that have occurred as a result of subdivision and development activity, as well as changes that may occur in the future due to revisions to comprehensive plans, zoning maps, codes, or state and federal regulations.

Based on the Land Use Article, development and other development-related activity are to be consistent with the adopted plans of the jurisdiction and should implement the state Planning Visions.

The annual report also contains a local land use goal and data on specific "measures and indicators." Measures and indicators include data on the amount, share, and density of growth inside and outside of Priority Funding Areas (PFAs). They are meant to provide a way of tracking progress towards meeting the state and local land use goals. More information on this requirement can be found in the Measures and Indicators section of this annual report.

The Carroll County Planning and Zoning Commission provides this report on behalf of the County, as well as the eight Municipalities.

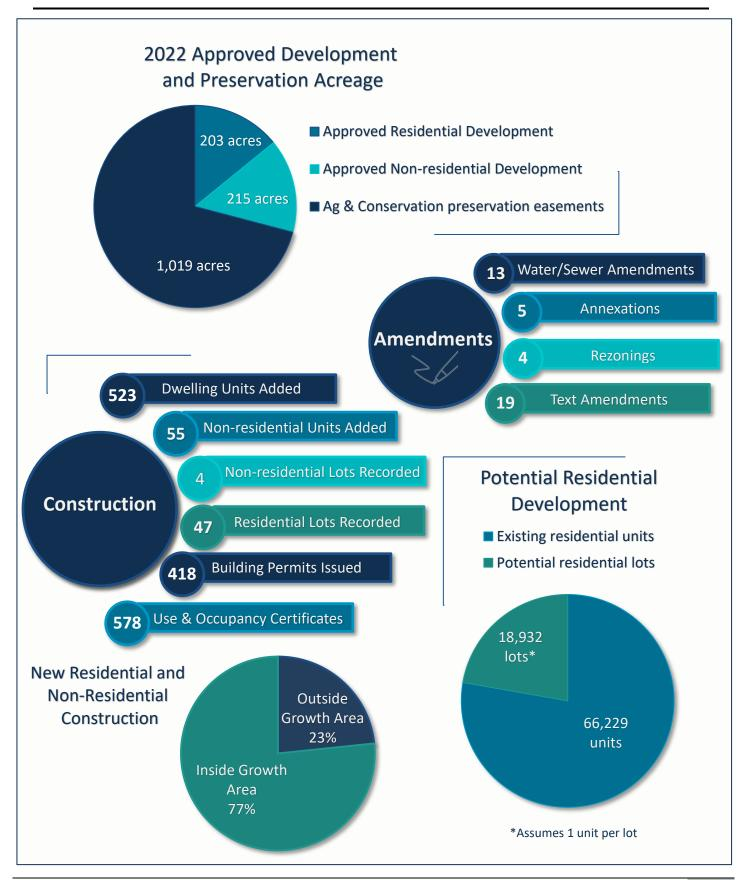
The Municipalities provide the County with the planning and development-related data to be included in the report.

The Land Use Article requires the Planning Commission to "prepare, adopt, and file an annual report, on or before July 1 of each year for the previous calendar year, with the local legislative body."

The annual report is posted on the Carroll County Carroll County Department of Planning website. Copies are also provided to the Maryland Carroll County Department of Planning.



2022 Development at-a-glance



New Plans Adopted & Plan Amendments Adopted

Carroll County Water & Sewer Master Plan

There were several amendments to the Carroll County Water and Sewer Master Plan that became effective in 2022 as part of the Fall 2021 and Spring 2022 Amendment Cycles. These amendments pertained to the Town of Manchester, City of Westminster, Town of Hampstead, Town of Union Bridge, and the Freedom Area.

On December 16, 2021, the Board of County Commissioners adopted the Fall 2021 Amendment Cycle to the 2019 Carroll County Master Water and Sewer Plan (Resolution No. 1130-2021). The amendments became effective when final approval was received from the Maryland Department of the Environment (MDE) on February 7, 2022, for the Fall 2021 cycle.

On July 28, 2022, the Board of County Commissioners adopted the Spring 2022 Amendment Cycle to the *2019 Carroll County Master Water and Sewer Plan* (**Resolution No. 1150-2022**). The amendments became effective when final approval was received from the Maryland Department of the Environment (MDE) on October 7, 2022, for the Spring 2022 cycle.

Water

Fall 2021

Town of Manchester:

- 1. Removed the portion of Three Russells LLC, 0 Locust Lane, property (Acct. ID 0706053165) within the Town limits from the Projected Water Supply Demands and Planned Capacity table & updated the Manchester Water Service Area map, placing the property in Long Range. Shown in Map 1 on page 5.
- 2. Removed the Thomas Tree Farm, 3501 Hanover Pike, (Acct ID 0706017444) from the Projected Water Supply Demands and Planned Capacity table & updated the Manchester Water Service Area map, placing the property in Long Range/No Planned Service. Shown in Map 1 on page 5.
- 3. Added Woodhaven Building and Development properties (formerly Lippy and Old Towne) (Acct. ID 0706010547) demand for 32 lots to the Projected Water Supply Demands and Planned Capacity table & updated the Manchester Water Service Area map, placing these properties in Priority. Shown in Map 1 on page 5.
- 4. Added portions of PV Manchester LLC (Patriots Overlook) (Acct IDs 0706069592 & 0706069606) to the Projected Water Supply Demands and Planned Capacity table & updated the Manchester Water Service Area map, placing them into Priority. Shown in Map 1 on page 5.

City of Westminster:

Removed the Clifford A. Dull property (Acct. ID 0707001223) from the Existing Service Area (W-1) and placed in No Planned Service of the Westminster Water Service Area Map. Removed 7,285 GPD (based on a BLI of 31 units x 235 GPD/unit) from Priority Planning in the Projected Water Supply Demands and Projected Capacity table. Shown in Map 2 on page 6.

Spring 2022

Town of Union Bridge:

Moved 526 Green Valley Rd and 536 Green Valley Rd from Long Range Planning (W-6) for water to the Existing Service Area (W-1) on the Union Bridge Water Service Area Map. Shown in Map 3 on page 7.

Sewer

Fall 2021

Freedom Area:

Added 5715 Meyerfield Court to the Freedom Sewer Service Area map for Priority Service (S-3). Also added 250 gpd to Priority Planning for residential demand to accommodate this lot. Shown in Map 4 on page 8.

Town of Manchester:

- 1. Removed the portion of Three Russells LLC, 0 Locust Lane, property (Acct. ID 0706053165) within the Town limits from the Projected Sewer Supply Demands and Planned Capacity table and updated the Manchester Sewer Service Area map, placing the property in Long Range. Shown in Map 5 on page 9.
- 2. Added both Woodhaven Building and Development properties (formerly Lippy and Old Towne) (Acct. ID 0706010547) demand for 32 lots to Priority and moved demand for 8 lots from Future to Priority in the Projected Sewer Supply Demands and Planned Capacity table & updated the Manchester Water Service Area map, placing these properties in Priority. Shown in Map 5 on page 9.
- 3. Added portions of PV Manchester LLC (Patriots Overlook) (Acct IDs 0706069592 & 0706069606) demand for 11 lots to Priority and moved demand for 26 lots from Future to Priority in the Projected Sewer Supply Demands and Planned Capacity table & updated the Manchester Sewer Service Area map, placing them in Priority. Shown in Map 5 on page 9.

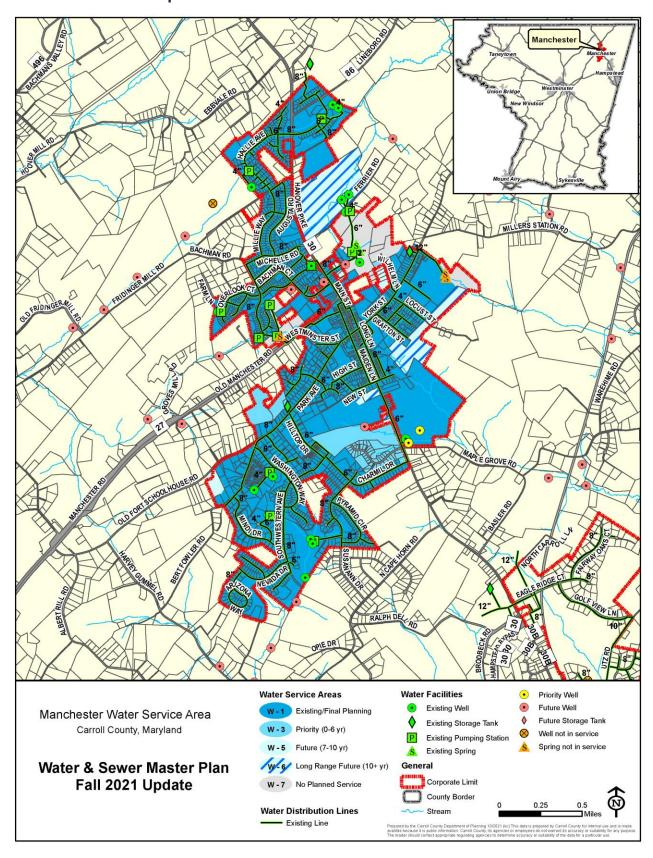
Spring 2022

Town of Hampstead:

- 1. Moved 17,200 gpd demand for the Industrial Development Authority (IDA) properties to Priority Planning from Future Planning for other demand to accommodate the balance of sewer not covered by demand of the Trenton Mill Farms Partnership property moving to Future Planning. Shown in Map 6 on page 10.
- 2. Updated the Hampstead Sewer Service Area map, moving portions of the IDA properties from Future Service to Priority Service, and moved the Trenton Mill Farm Partnership property from Priority Service to Future Service as requested by the Town of Hampstead. Shown in Map 6 on page 10.

Town of Union Bridge:

Moved 526 Green Valley Rd and 536 Green Valley Rd from Long Range Planning (S-6) for sewer to the Existing Service Area (S-1) on the Union Bridge Sewer Service Area Map. Shown in Map 7 on page 11.



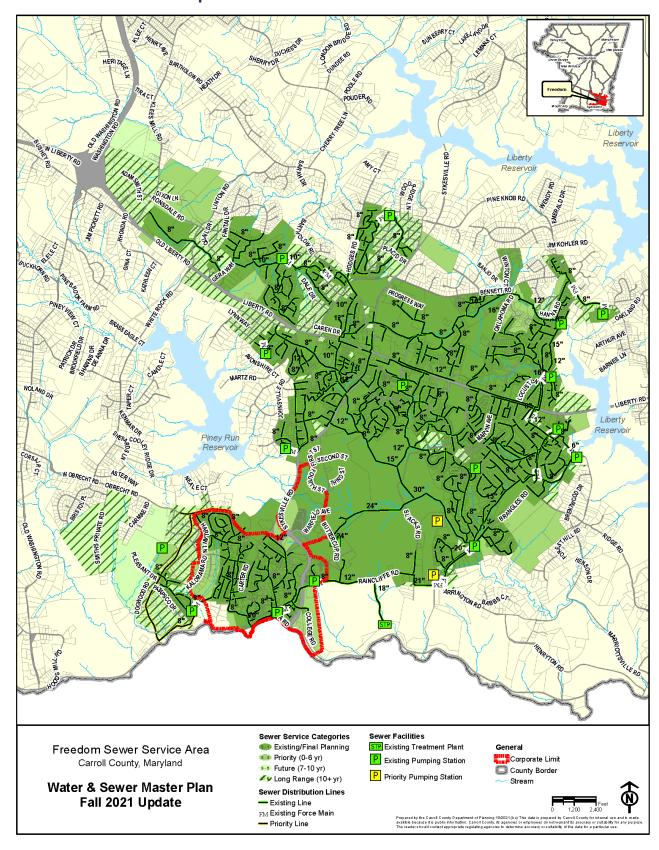
Map 1: Town of Manchester Water Service Area

NEW WEST DR WARFIEL DS BURG RE Water Service Categories P Existing Pumping Station Westminster Water Service Area Corporate Limit w-1 Existing/Final Planning Existing Well Carroll County, Maryland R Existing Reservoir Proposed Union Mills Waterline w-3 Priority (0-6 yr) Existing Treatment Plant Priority Well County Border w-5 Future (7-10 yr) Water & Sewer Master Plan Existing Storage Tank Future Well Fall 2021 Update Water Distribution Lines Existing Line ✓ Priority Line

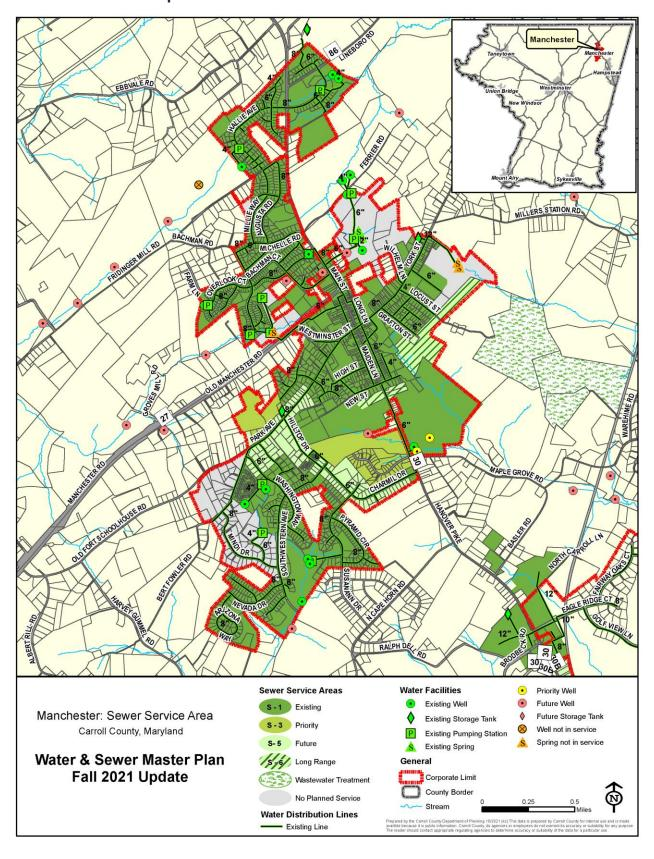
Map 2: City of Westminster Water Service Area

BARKHI STEM RD GREEN VALLEY RD Frederick County Water Service Categories **Water Distribution Lines** Existing Line W Existing/Final Planning Union Bridge Water Service Area W-3 Priority (0-6 yr) Priority Line Carroll County, Maryland W-5 Future (7-10 yr) Future Line M/6 Long Range Future (10+ yr) Raw Water Line General **Water Facilities** County Border Existing Well Water & Sewer Master Plan Corporate Limit Existing Storage Tank Spring 2022 Update P Existing Pumping Station • Priority Well Priority Storage Tank Future Treatment Plant Prepared by the Carroll County Department of Planning 5/2022 (kc) This data is p internal use and is made available because it is public information. Carroll County do not warrant its accuracy or suitability for any purpose. The reader should conta agencies to determine accuracy or suitability of the data for a particular use. Future Well

Map 3: Town of Union Bridge Water Service Area

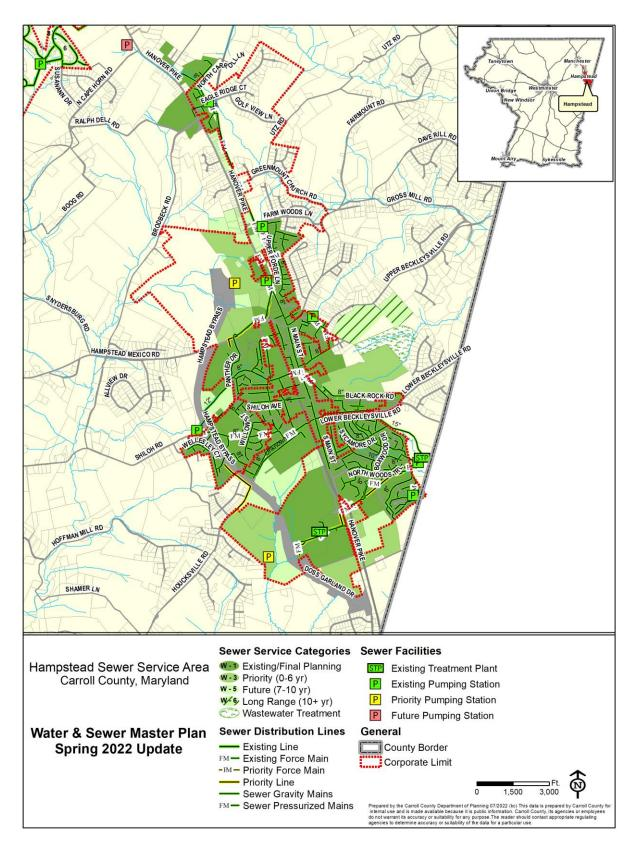


Map 4: Freedom Area Sewer Service Area



Map 5: Town of Manchester Sewer Service Area

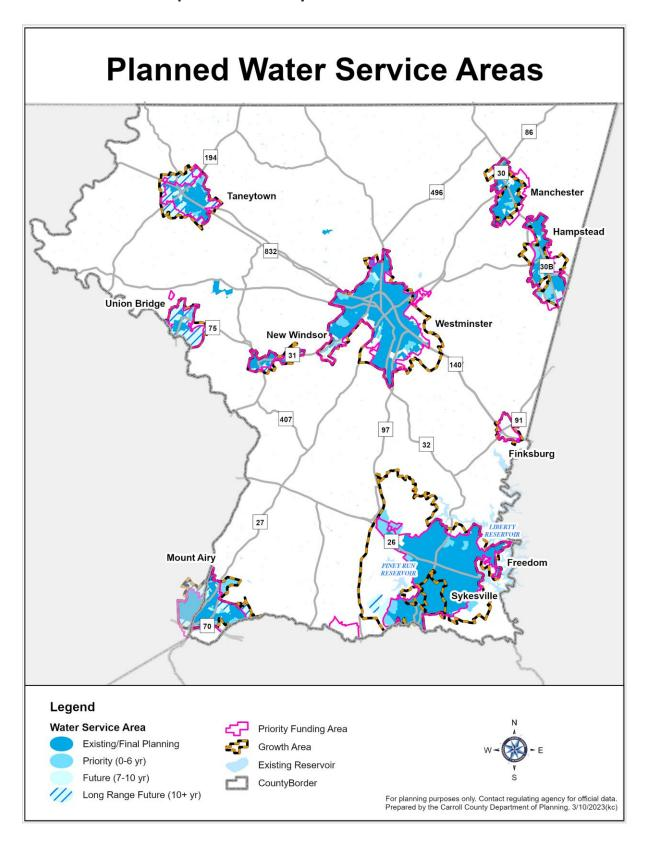
Map 6: Town of Hampstead Sewer Service Area



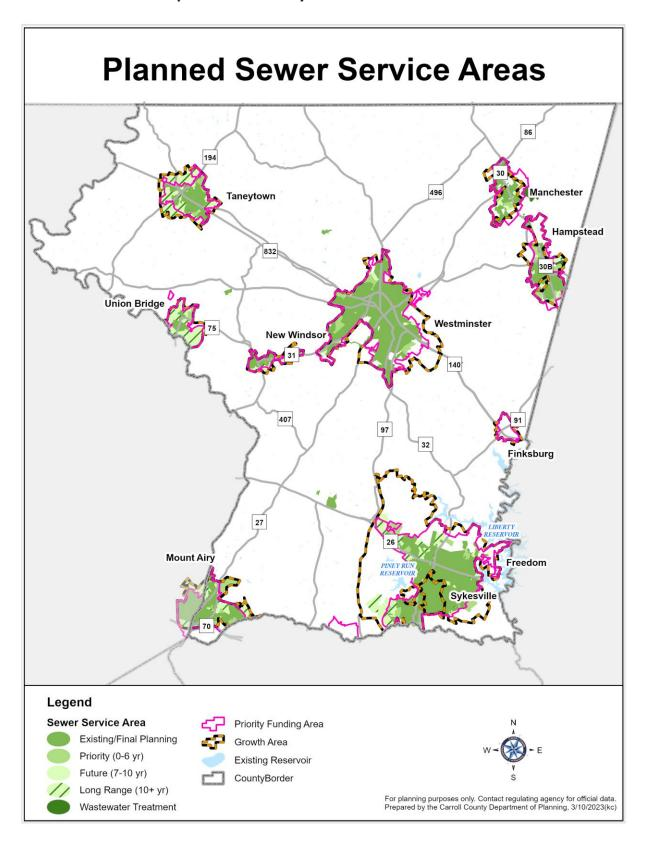
BARKHII STEM RD BROADWAY ST 18 18 E THOMAS GREEN VALLEY RD Frederick County Union Bridge Sewer Service Area Sewer Service Categories Sewer Facilities Carroll County, Maryland w-1 Existing/Final Planning **Existing Treatment Plant** W-3 Priority (0-6 yr) **Existing Pumping Station** W-5 Future (7-10 yr) W- Long Range (10+ yr) Water & Sewer Master Plan Sewer Distribution Lines General Spring 2022 Update County Border Existing Line FM- Existing Force Main Corporate Limit Priority Line FM- Sewer Pressurized Mains Prepared by the Carroll County Department of Planning 5/2022 (kc) This data is internal use and is made availible because it is public information. Carroll Cound on ot warrant its accuracy or suitability for any purpose. The reader should con agencies to determine accuracy or suitability of the data for a particular use.

Map 7: Town of Union Bridge Sewer Service Area

Map 8: 2022 Countywide Water Master Plan



Map 9: 2022 Countywide Sewer Master Plan



Subdivisions and Site Plans Approved

County Subdivisions and Site Plans Approved

The following Tables 1 and 2 list all new subdivisions and site plans in the County that received final approval during calendar year 2022. Map 10 on Page 18 shows the location of these subdivisions and site plans. During 2022, 25 plans were approved in the unincorporated parts of the County, involving a gross total of roughly 381.77 acres. The tables also include residential and commercial site plans and subdivisions that were amended or expanded.

Residential

Table 1 - County Residential Site Plans and Subdivisions	
2022	

Location # (Map 10)	Name	New Lots	Units	Acres	Zoning	Election District
1	Gamber Overlook	3	3	30.048	Conservation	4
2	High View Estates, Resubdivision of Lot 2A	1	1	9.638	Agricultural/Conservation	13
3	Jeff's Domain	1	2	6.261	Agricultural	3
4	Lake Hills, Section 3	1	1	5.03	Conservation	5
5	Mechalske Overlook	1	0	10.121	Agricultural	9
6	Nells Acres, Section 2	0	129	25.97	R-40,000	5
7	Schalk Ridge 2	1	1	20.026	Agricultural	6
8	Smith Acres	1	1	1.651	Agricultural	11
9	Smithburger Property	2	2	32.82	Agricultural	7, 11
10	Sun Valley Section 3	7	7	12.39	R-40,000	9
11	Walnut Ridge 8	6	6	15.05	R-20,000	7
12	Walter's Acres	3	4	30.683	Conservation	5

27 Lots/157 units/199.688 Acres

Source: Carroll County Bureau of Development Review; Carroll County Department of Planning

Non-Residential

Table 2 – County Non-residential Site Plans and Subdivisions 2022

Location # (Map 10)	Name	Туре	Acres	Zoning	Election District
13	Austin City Limits, South Carroll Gateway Industrial Park, Lot 4	Industrial	3.49	I-2 Industrial Heavy	14
14	Buttercup Road Property	Commercial	11.483	I-2 Industrial Heavy	5
15	Carroll County Farm Museum Pavilion	Public	117.71	Conservation	7
16	Carroll Station III	Commercial	0.562	C-2 - Commercial Medium Intensity	5
17	Central Maryland Service & Distribution Center, Lot 1, Amended	Commercial	3.81	I-1 Light Industrial	14
18	Dede World Business Center	Commercial	5.447	C-2 - Commercial Medium Intensity	4
19	Eldersburg Plaza, Resubdivision of Tract 1	Commercial	6.061	C-2- Commercial Medium Intensity	5
20	EMH Environmental	Commercial	3.94	C-2- Commercial Medium Intensity	14
21	Fairhaven Main Entry & Commons Renovations	Commercial	1.08	R-10,000 Residential	5
22	Greater Baltimore Temple, 2 nd Amended	Religious establishment	5.518	R-40,000 Residential	4
23	Long Reach Farm, Lot 20	Commercial/Residential	6.58	C-2 - Commercial Medium Intensity	14
24	Wakefield Solar Facility	Industrial	8.69	I-2 Industrial Heavy	11
25	Westminster Lawn Service	Commercial	7.711	Agricultural	6

182.082 Acres

Source: Carroll County Bureau of Development Review; Carroll County Department of Planning

Municipal Subdivisions and Site Plans Approved

Tables 3 and 4 list all new subdivisions and site plans in the Municipalities that received final approval during the calendar year of 2022. The locations of these subdivisions and site plans are also shown on Map 10. During 2022, a total of 17 substantive plans were approved in the Municipalities, covering approximately 36.1142 acres.

Residential

Table 3 – Municipal Residential Site Plans and Subdivisions 2022						
Location # (Map 10)	Name	Lots	Units	Acres	Zone	Municipality
26	Frederick Street Commons	1	0	.5243	Downtown Business	Taneytown
27	Lot Five, Section Two, Pine Knoll Development	2	1	2.492	R-10,000	Westminster
		3	Lots/1	Jnit / 3.016	3 Acres	

Source: City of Westminster, City of Taneytown, Carroll County Bureau of Development Review

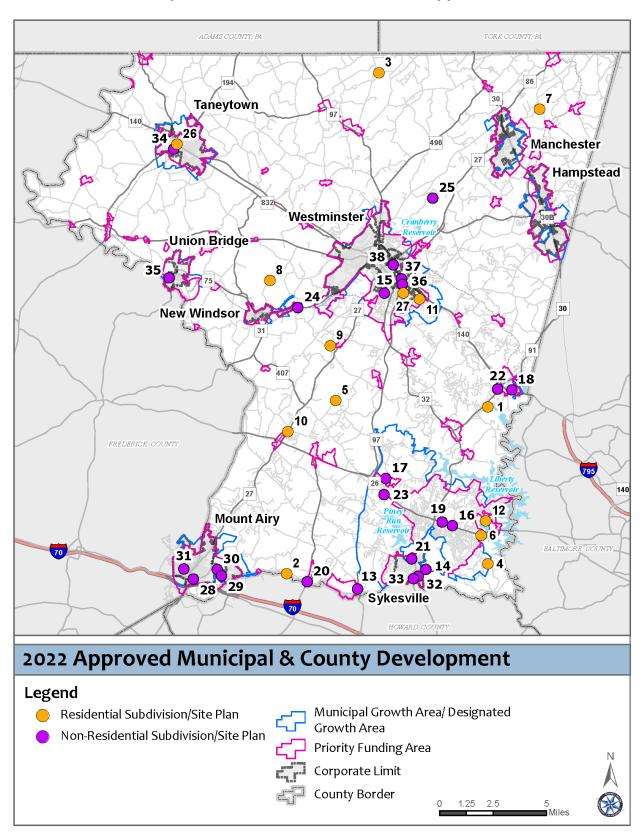
Non-Residential

	Table 4 – Municipal Non-residential Site Plans and Subdivisions						
		2022					
Location # (Map 10)	Name	Туре	Acres	Zoning	Municipality		
28	Shiny Shell Carwash	Commercial Carwash	1.15	Community Commercial	Mount Airy		
29	Twin Arch Business Park, Section 2, Lot 20	Flex Industrial building	1.70	Industrial	Mount Airy		
30	Twin Arch Industrial Subdivision, Ph#2, Lot 7	Mini Storage	2.33	Industrial	Mount Airy		
31	Twin Ridge Professional Park, Section 2, Lot 18A	Flex Industrial buildings	3.42	Industrial	Mount Airy		
32	Amended Site Plan for Stone House restaurant- 7591 College Ave	ADA access ramp relocation	3.157	Business- Local	Sykesville		
33	Sykesville Station Addition- 7618 Main St	Kitchen Addition	0.09	Business- Local	Sykesville		

34	Duffy Box	New building for cardboard recycling	6.5529	Restricted Industrial	Taneytown
35	Locust Wetland	Mitigation Project	2.0	Conservation	Union Bridge
36	404 Malcolm Drive Medical Center	Commercial	3.87	B-Business	Westminster
37	Valvoline Instant Oil Change	Commercial	0.49	B-Business	Westminster
38	Westminster Station Phase 2	Commercial	8.3380	B-Business	Westminster
		33.0979 Acres			

Source: Town of Mount Airy, Town of Sykesville, City of Taneytown, Town of Union Bridge, City of Westminster, Carroll County Bureau of Development Review

Map 10: Subdivisions and Site Plans Approved



Zoning Map Amendments

During 2022, there were 5 annexations and 4 rezonings. The 5 annexations included one in Hampstead, one in Taneytown, one in Union Bridge, and two in Westminster, and the 4 rezonings included two for a split zone rezoning of a single property in the Freedom area, two properties as part of Carroll County's By-request Comprehensive Rezoning and ordained by County **Ordinance No. 2022-02**, and one was a rezoning of two parcels in Hampstead. Descriptions of the annexations are explained in Table 5, and rezoning descriptions are listed in Table 6 (p.19). Both are displayed in Map 11 on page 21.

Annexations

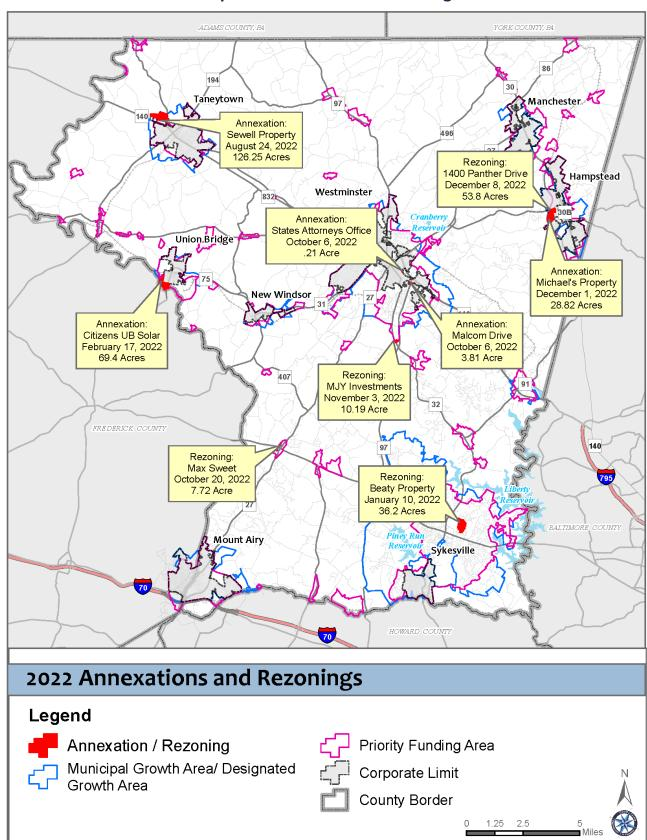
	Table 5 – Annexations 2022						
County Res. No.	Name	Acreage	Jurisdiction & Annexation #	Zoning From County/To Municipal	Effective Date		
1169- 2022	Michaels Property	28.82	Hampstead #44	R-20,000 / R-10,000	December 1, 2022		
1157- 2022	Sewell Property	126.708	Taneytown #48	Agriculture / R-10,000	September 15, 2022		
1138- 2022	Citizens UB Solar, LLC	69.340	Union Bridge	I-1, I-2, Conservation / "I-R" Restricted Industrial, Conservation	January 22, 2021		
1164- 2022	404 Malcolm Dr.	3.81	Westminster #73	C-2 / "B" Business	October 27, 2022		
1163- 2022	States Attorney's Office	.21	Westminster #74	C-2 / "B" Business	October 27, 2022		

Source: Carroll County Department of Planning, Town of Hampstead, City of Taneytown, Town of Union Bridge, City of Westminster

Rezonings

	Table 6 – Rezonings						
		2022					
Rezoning Case No.	Name	District Change	Acres	Effective Date	Plan Reference		
C2-05-2020- 0028 & R20-05- 2020-0042	Beaty	99 acres of Light Industrial (I-1) and Conservation (C) to 7.4 ac. Residence (R-40,000), and 58.8 ac. Residence, Suburban (R-20,000); 32.8 ac. Light Industrial (I-1) remained unchanged,	66.2	January 10, 2022	Freedom		
#226	Max Sweet Property	Agriculture (A) to Commercial Medium (C-2)	7.161	October 20, 2022	Carroll County		
#227	MJY Investments, LLC.	Agriculture (A) to Commercial Medium (C-2)	10.1926	November 3, 2022	Carroll County		
2022-01	1400 Panther Drive	53.87 acres Public Conservation to 45.6 acres Historic and 8.2 acres General Business	53.87	February 8, 2022	Hampstead		

Source: Carroll County Department of Planning



Map 11: Annexations & Rezonings

Zoning Text Amendments

Zoning Text Amendments That Resulted in Changes in Development Patterns

The following revisions to local County and Municipal ordinances substantively affected future development patterns within the County.

County:

Ordinance No. 2022-03: Adopted amendments to numerous Sections of Chapter 158, the Zoning Code, regarding the Residential Districts, as follows: The addition, modification, and deletion of certain definitions; The revision of the Purposes of the R-40,000, R-20,000, R-10,000 and R-7,500 Districts; The modification of Principal Uses, Accessory Uses, Regulations, and Bulk Requirements in the above residential districts; The revision of the process for administrative adjustments for the Zoning Administrator.

Ordinance No. 2022-04: Adopted amendments to numerous Sections of Chapter 155, the Subdivision Regulations, regarding the Residential Districts, as follows: The modification of one definition; The elimination of the calculation of density in a cluster subdivision based on a conventional plan; The addition of minimum lot sizes in a cluster subdivision.

Ordinance No. 2022-17: Adopted amendments to Sections 158.079, 158.084, 158.156, and 158.159 of the Zoning Code as follows: I-1 Business/Industrial Park- added a definition, added the allowance of self-storage facilities, modification to the parking requirements to self-storage, and modification to signage requirements; I-1 and C-3 Business Park and Business/Industrial Park – modified bulk requirements; I-1 Industrial Park – modified retail size, allowable uses, Industrial Park subdivision, and parking regulations; C-3 Business Park – modified Business Park subdivision and parking regulations

Ordinance No. 2022-18: Adopted amendments to Sections 158.081 and 158.153 for the allowance of ground-mounted solar in the Employment Campus District (EC) as a conditional use on a solar field of no more than 25 acres in size or not to exceed 50% of the total gross acreage or whatever is lesser.

Ordinance No. 2022-19: Adopted comprehensive amendments to the entirety of Chapter 155 as follows: Retired the Development Review Manual and absorb applicable sections of the Manual into the Code and website; Reconfigured Chapter 155 to streamline layout; Revised text throughout for clarity and predictability; Differentiated subdivision requirements and process from site plan requirements and Process; Added key items to the Definitions section; Moved parking requirements to Chapter 158; Amended portions of the Administrative Modifications section.

Ordinance No. 2022-20: Adopted amendments to numerous Sections of Chapter 158, the Zoning Code, regarding the Agricultural and Conservation Districts as follows: The addition, modification, and

deletion of certain definitions; Modifications to general regulations; Amendments to Purpose and Intent of the districts; Changes to the regulations regarding principal and accessory uses; Modifications to the bulk requirements; And other various changes to the Code pertaining to the Agricultural and Conservation zoning districts.

Ordinance No. 2022-21: Adopted amendments to Sections 155.005, 155.095, and 155.033 of the Subdivision Regulations regarding the Agricultural and Conservation Districts, as follows: Amended Definition modification of Attached Accessory Dwelling; Revised the Cluster Subdivision Requirements; Restricted development on Agricultural Remaining Portions.

Municipality:

Hampstead

Ordinance No. 544: Adopted 11/08/2022; Changes to the Historic District Zoning text in the Town Code

Mount Airy

Ordinance No. 2022-2: Adopted 03/07/2022; Proposed changes to the development fees
Ordinance No. 2022-3: Adopted 03/07/2022; Proposed changes to the Public Safety Benefit Charge
Ordinance No. 2022-10: Adopted 05/02/2022; Proposed changes to the Chapter 47 Building
Construction

Ordinance No. 2022-12: Adopted 12/07/2022; Proposed changes to the FSD (Forest Stand Delineation)

New Windsor

Ordinance No. 09-19-22: Adopted 09/19/2022; In "Signs" Chapter – to clarify the definition of "banner".

Sykesville

Ordinance No. 2022-06: Adopted 12/12/2022; An update to Zoning code regarding signage within Town limits.

Taneytown

Ordinance No. 10-2022: Adopted 12/12/2022; (g) allows other similar businesses and (3) Residential *Ordinance No. 2022-11*: Adopted 12/12/2022; Yard exceptions for corner lots. Allows for fencing and sheds meeting certain criteria in equivalent front yards.

Union Bridge

Ordinance No. 318: Adopted 03/28/2022; To provide for additional regulations in the BL-Local Business District

Ordinance No. 317: Adopted 06/27/2022; To provide regulations, criteria, and procedures for any new solar energy conversion facilities

Westminster

Ordinance No. 942: Adopted 08/22/2022; Add microbreweries and pub breweries in certain zones 164-155.6

Amendments to Priority Funding Area Boundaries

Amendments to PFA Boundaries

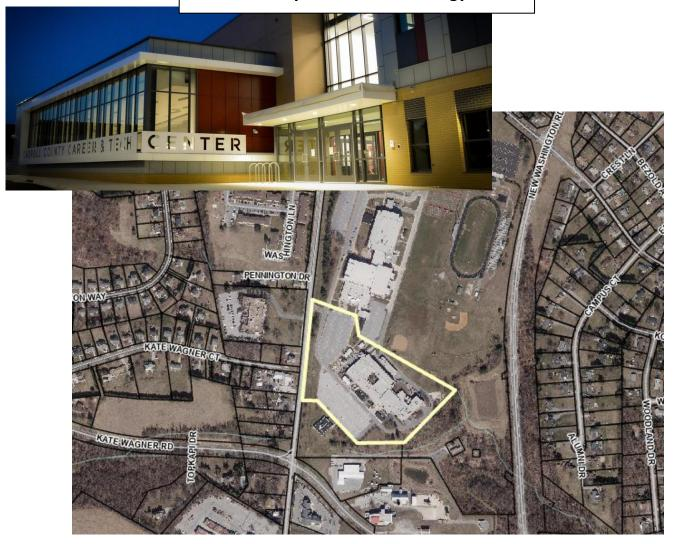
There were no changes to PFA boundaries in Carroll County during 2022.

Schools

New Schools or Additions to Schools

The 89,690 square foot Carroll County Career & Technology Center was constructed and opened in 2022.

Carroll County Career & Technology Center



New Roads or Substantial Changes in Roads or Other Transportation Facilities

Table 7 describes additions that occurred to the County's roadway network in 2022. The changes were primarily system maintenance and local in nature.

Table 7: New Roadway Construction 2022						
County Road Name	From	То	Type of Change			
Baughman Mill Road	Carroll Warehime	Rd to Pavement at RR Tracks	Gravel to Paving			
Kern Road	Shalk Rd #1 to Cro	ssroads Schoolhouse Rd	Gravel to Paving			
York Road #1 and Triangle	Baughman Mill Rd	to 470' from Alesia Lineboro Rd	Gravel to Paving			
Schalk Road 2	360' from Schalk F	Rd #1 to 100' from Alesia Rd	Gravel to Paving			
Boog Road	Cape Horn Rd 100	' S. Ent. to Cape Horn Rd 130' N Ent.	Gravel to Paving			
Turkeyfoot Road Segment 1	Md 97 to Cherryto	own Rd Apron	Gravel to Paving			
Turkeyfoot Road Segment 2	Cherrytown Rd Ap	ron to Silver Run Rd	Gravel to Paving			
Turkeyfoot Road Segment 3	Silver Run Rd to H	umbert Schoolhouse Rd	Gravel to Paving			
Kowomu Trail	W. Saw Mill Rd to	200' before Rinehart Rd	Gravel to Paving			
Basehores Mill Road	Bear Run Rd to Ma	ayberry Rd	Gravel to Paving			
Hughes Shop Road	200' from Pleasan	t Valley Rd to Stone Rd	Gravel to Paving			
Indian Valley Trail	Pleasant Valley Rd	to Pinch Valley Rd	Gravel to Paving			
Pinch Valley Road	Woods Rd to Pleas	sant Valley Rd	Gravel to Paving			
Baugher Road	0.63 mi from MD	140 to Hughes Shop Rd	Gravel to Paving			
John Shirk Road	Otterdale Mill Rd	to Stover Rd	Gravel to Paving			
Stover Road	187' from Hapes N	Aill Rd to 130' from Crouse Mill Rd	Gravel to Paving			
Naylors Mill Road	Middleburg Rd to	Six Bridges Rd	Gravel to Paving			
Stem Road	0.13 mi from Hoff	Rd to 100' from South Pipe Creek Rd	Gravel to Paving			
Ladiesburg Road	0.20 mi from Qual	ker Mill Rd to Shepherds Mill Rd	Gravel to Paving			
Bethel Road	Gillis Rd to Woodb	oine Rd	Gravel to Paving			
Carzil Drive	550' from Ridgem	ont Dr to Cul-de-Sac	Road Extension			
Municipal Road Name	From	То	Type of Change			
Hampstead						
Shanelle Court	Main Street to Cul	De Sac	Newly constructed Town road			

Municipal Road Name	From	То	Type of Change
Westminster			
North Chandler Drive	Cool Water Way to	Dead end	New Road
Blue Moon Lane	North Chandler Driv	e to 719 Blue Moon Lane	New Road
Cool Water Way	North Chandler Driv	e to Blue Moon Lane	New Road
Stonegate Road	North Chandler Driv	e to Blue Moon Lane	New Road
North Chandler Drive	Scarlet Sky Drive to	Friendship Road	New Road
Friendship Road	North Chandler Driv	e to Stonegate Road	New Road
Scarlet Sky Drive	North Chandler Driv	e to Redwood Drive	New Road
Redwood Dr	Scarlet Sky Drive to	Dead end	New Road
Starry Night Drive	Redwood Drive to 7	05 Starry Night Drive	New Road

Source: Carroll County Department of Public Works, Town of Hampstead, City of Westminster

APFO Restrictions

Developments that were modified due to APFO Restrictions

There were no developments that were modified due to APFO restrictions in 2022.

Parks

New Parks/Park Changes

County:

Carroll County added no new parks in 2022. County efforts were focused on improvements to existing parks.

Municipality:

Hampstead

There was an installation of a new larger band shell, along with new benches and retaining wall at **War Memorial Park** on Main Street. Also installed new ADA compliant concrete pad and walkway, refurbished the Santa Shed, and upgraded the electric in the park.

There was an installation of new climbing wall and log roller and repaving of walking trail at **Chief Sites Park** on Lower Beckleysville Road.

New Windsor

Fountain Park is a new facility located at the corner of Main and High Streets.

Taneytown

Bollinger Park at 3920 Fringer Road was conditional approval on June 22, 2022, for a Nature Park and pollinator garden with walking trails.

There was an installation of fencing for a large and small dog park at **Roberts Mill Park** at 4501 Stumptown Road.

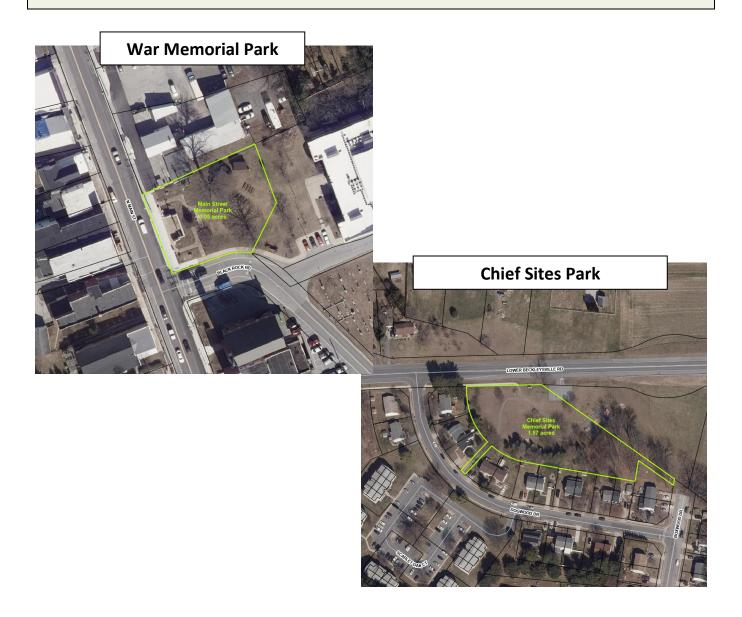
Westminster

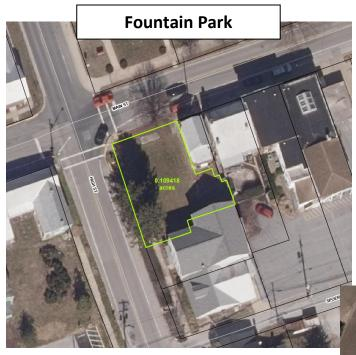
Lines were added to the tennis courts at **King Park** on Chase Street to create pickleball courts.

Lines were added to the tennis courts at **Westminster City Park** on Longwell Avenue to create more pickleball

Indoor pickleball courts were add to the gymnasium at **Westminster Family Fitness Center** on Longwell Avenue.

There was an expansion and renovation to the main pool at the **Westminster Municipal Pool** on Royer Road, and the community room was remodeled.

















Amendments & Growth-Related Changes in Development Patterns

Consistency of Development Changes

Pursuant to § 1-208 of the Land Use Article of the Annotated Code of Maryland, the annual report shall state whether changes in development patterns during the preceding calendar year were or were not consistent with: each other; the recommendations of the last annual report; the adopted plans of the local jurisdiction; the adopted plans of all adjoining local jurisdictions; and the adopted plans of state and local jurisdictions having responsibility for financing or constructing public improvements necessary to implement the local jurisdiction's plan.

During **2022**, all changes in development patterns, ordinances, and regulations were found to be consistent with the adopted plans of Carroll County, the Municipalities, as well as those of the state and all adjoining local jurisdictions. These changes furthered the Twelve Visions established in § 1-201 of the Land Use Article of the Annotated Code of Maryland.

Measures &

Indicators

In 2009, the State of Maryland enacted the "Smart, Green, and Growing – Annual Report – Smart Growth Goals, Measures, and Indicators and Implementation of Planning Visions" legislation (SB 276/HB 295).

The legislation was based upon the contention that the State's 12 planning visions will not be realized unless local jurisdictions begin to set goals for incremental progress toward achieving them. The legislation established a statewide land use goal "to increase the current percentage of growth located within the priority funding areas and to decrease the percentage of growth located outside the **priority funding areas."** Local jurisdictions are now required to develop a percentage goal toward achieving the statewide goal. Progress toward achieving the local land use goal is to be described in an annual report that also tracks changes in development patterns and policies and reports on five smart growth measures and indicators.

The Planning Annual Reports have been required to include the measures and indicators since July 1, 2010.

In order to satisfy the requirements in the legislation, in addition to the existing requirements, the annual report examines and reports on the following measures and indicators:

- Amount and share of growth that is being located inside and outside the Priority Funding Area (PFA)
- Net density of growth that is being located inside and outside the PFA;
- Creation of new lots and the issuance of residential and commercial building permits inside and outside the PFA;
- Development capacity analysis, updated once every 3 years, or when there is a significant zoning or land use change;
- Number of acres preserved using local agricultural land preservation funding;
- Information on achieving the statewide goals, including:
 - The local land use goal;
 - The time frame for achieving the local goal;
 - The resources necessary for infrastructure inside the PFA and land preservation outside the PFA; and
 - Any incremental progress made towards achieving the local goal.

The reported data are provided here for PFAs, Municipal Growth Areas (MGAs), and Designated Growth Areas (DGAs), which are applicable to Freedom and Finksburg. Historically, the County has not tracked population growth by PFA. Since January 1988, the County has been tracking Use and Occupancy Certificates (U&Os) as they relate to the County's eight MGAs and two DGAs. Population and households have been estimated on a monthly basis by adding U&O data to the most recently available Census data. These estimates are generated for election districts, MGAs / DGAs, and Municipalities.

Residential Dwelling Units by Priority Funding Area (PFA)

To measure the amount and share of residential development that occurred inside and outside of PFAs, the number of new dwelling units added (i.e., Use & Occupancy Certificates issued) in 2022 was identified and compared to the number of dwelling units that existed as of December 31, 2021. Table 8 shows the dwelling units added within each PFA in 2022, as well as the cumulative total at the end of 2022. Table 9 shows the cumulative number of dwelling units for all areas both inside and outside PFAs. Map 14 on Page 42 illustrates the location of new residential growth relative to PFA boundaries, showing a trend of more units in the PFA.

Table 8 – Residential Dwelling Units by PFA 2022						
Priority Funding Area	PFA Totals as of 12/31/21	2022 Units Only	PFA Totals as of 12/31/22	% of PFA Totals		
Finksburg	140	0	140	0.4%		
Freedom (Sykesville Excluded)	8,846	7	8,853	23.6%		
Sykesville	1,663	61	1,724	4.6%		
Hampstead	3,022	3	3,025	8.1%		
Manchester	2,121	5	2,126	5.7%		
Mount Airy	3,535	24	3,559	9.5%		
New Windsor	759	65	824	2.2%		
Taneytown	3,080	156	3,236	8.6%		
Union Bridge	495	0	495	1.3%		
Westminster	11,278	77	11,355	30.3%		
Rural Villages	2,093	4	2,097	5.6%		
Total	37,032	402	37,434	100%		

5-Year Trend			
	New Units		
Year	% Inside		
	PFA		
2018	54.3		
2019	66.2		
2020	66.4		
2021	77.3		
2022	76.9		

Source: Carroll County Department of Planning, Carroll County Department of Technology Services

Table 9 – Dwelling Units Inside vs. Outside PFAs 2022								
Area County % of County 2022 % of 2022 County Total as of 12/31/21 2021 Only Units Units Units Units Units Units Total in 202								
Total Inside PFAs	37,032	55.6%	402	76.9%	37,434	55.7%		
Total Outside PFAs 29,601 44.4% 121 23.1% 29,722 44.3%								
Total	66,633	100%	523	100%	67,156	100.0%		

Residential Dwelling Units by MGA & DGA

For decades, Carroll County and its Municipalities have defined areas designated for annexation and future growth, beyond current Municipal limits. The term Municipal Growth Area (MGA) is applicable to Hampstead, Manchester, Mount Airy, New Windsor, Sykesville, Taneytown, Union Bridge, and Westminster. Designated Growth Area (DGA) is applicable to Freedom and Finksburg. These geographic areas are a very important part of how jurisdictions in Carroll County plan for future growth, development, and facilities. Table 10 shows the dwelling units added (i.e., Use & Occupancy Certificates issued) within each MGA/DGA in 2022, as well as the cumulative total at the end of 2022. Table 11 shows the cumulative number of dwelling units for all areas both inside and outside the MGA/DGA. Map 14 on Page 42 illustrates the location of new residential growth relative to MGA/DGA boundaries.

Table 10– Residential Dwelling Units by MGA/DGA 2022							
DGA Totals 2022 Units DGA Totals 9 MGA/DGA as of Only 12/31/22 To							
Finksburg	139	0	139	0.4%			
Freedom (Sykesville Excluded)	11,322	16	11338	29.9%			
Sykesville	1,685	61	1746	4.6%			
Hampstead	2,890	3	2893	7.6%			
Manchester	1,946	5	1951	5.1%			
Mount Airy	3,538	24	3562	9.4%			
New Windsor	806	65	871	2.3%			
Taneytown	3,153	156	3309	8.7%			
Union Bridge	511	0	511	1.3%			
Westminster	11,544	77	11621	30.6%			
Total	37,534	407	37,941	100%			

5-Year Trend			
New Units Year % Inside			
	DGA		
2018	56.0		
2019	69.0		
2020	65.3		
2021	78.5		
2022	77.8		

Source: Carroll County Department of Planning, Carroll County Department of Technology Services

Table 11 – Dwelling Units Inside vs. Outside MGA/DGA 2022							
Area	County Total % of County 2022 % of 2022 County Total % of County						
Total Inside MGAs / DGAs	37,534	56.4%	407	77.8%	37,941	56.5%	
Total Outside MGAs / DGAs 29,041 43.6% 116 22.2% 29,157 43.5%							
Total	66,575	100%	523	100%	67,098	100	

Non-Residential Units by PFA & MGA / DGA

To measure the amount and share of non-residential (office, retail, industrial, and institutional uses) development that occurred inside and outside of PFAs and MGA/DGAs, non-residential Use & Occupancy (U&O) certificates issued in 2022 were used to identify where new non-residential development occurred in 2022. Table 12 shows the number of units added within each PFA and MGA/DGA. The number of non-residential units added countywide (inside and outside PFA and MGA/DGA) is shown in Table 13. Map 14 on Page 42 indicates the location of the new non-residential units added in 2022.

Table 12- Non-Residential Units by PFA & MGA/DGA 2022						
	PI	FA	MGA	/ DGA		
Priority Funding Area	2022 Units	% of PFA Totals	2022 Units	% of MGA Totals		
Finksburg	4	10.5%	5	13.9%		
Freedom (Sykesville Excluded)	5	13.2%	7	19.4%		
Sykesville (Town)	1	2.6%	1	2.8%		
Hampstead	3	7.9%	3	8.3%		
Manchester	2	5.3%	1	2.8%		
Mount Airy	5	13.2%	4	11.1%		
New Windsor	0	0.0%	0	0.0%		
Taneytown	3	7.9%	3	8.3%		
Union Bridge	4	10.5%	4	11.1%		
Westminster	8	21.1%	8	22.2%		
Rural Villages	3	7.9%	N/A	N/A		
Total	38	100%	36	100%		

Source: Carroll County Department of Planning, Carroll County Department of Technology Services

Table 13 – Non-Residential Units Inside vs. Outside PFA & MGA/DGA 2022						
	PF/	4	M	GA / DGA		
Area	2022 Units					
Total Inside	38	69.1%	36	65.5%		
Total Outside 17 30.9% 19 34.5%						
Total	55	100%	55	100%		

The number of residential lots recorded in 2022 is shown by PFA and MGA/DGA in Table 14. Non-residential lots are shown in Table 15. The locations of the recorded lots in these tables in relationship to PFAs and MGA/DGAs are shown on Map 12 on page 37.

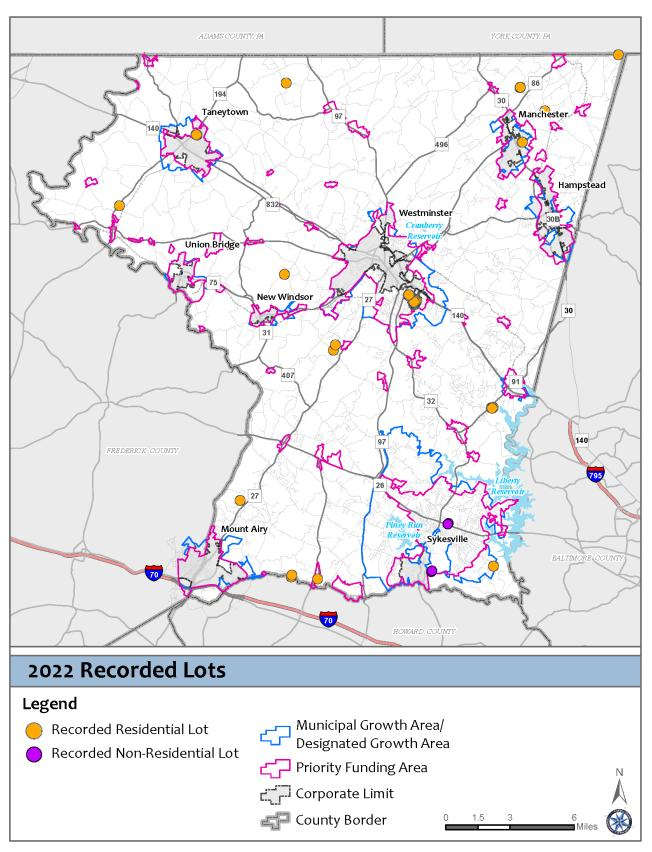
Table 14 – Number of Residential Recorded Lots by PFA & MGA/DGA 2022						
Area Total New Lots Created % In / % Out						
Inside PFA	31	66.0%				
Outside PFA	16	34.0%				
Total	47	100%				
Inside MGA/DGA	31	66.0%				
Outside MGA/DGA 16 34.0%						
Total	47	100%				

Source: Carroll County Bureau of Development Review; Carroll County Department of Planning

Table 15 - Number of Non-residential Recorded Lots by PFA & MGA/DGA 2022							
	Total						
Area	Total New Lots Created	% In / % Out					
Inside PFA	4	100.0%					
Outside PFA	0	0.0%					
Total	4	100%					
Inside MGA/DGA	4	100.0%					
Outside MGA/DGA 0 0.0%							
Total	4	100%					

Source: Carroll County Bureau of Development Review; Carroll County Department of Planning

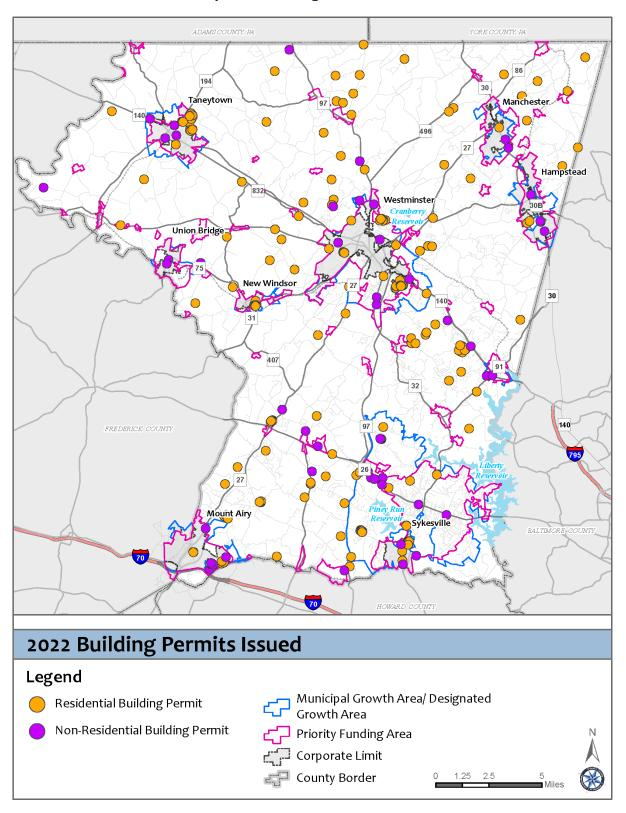
Map 12: Recorded Lots



The total number of building permits issued for new construction in 2022 was 418, as shown in Table 16. This includes permits issued within the Municipalities. Map 13 on page 39 shows the locations of the building permits issued in this table in relationship to PFAs and MGA/DGAs.

Table 16: - Building Permits Issued by PFA & MGA/DGA 2022							
Area	Totals	% In/% Out					
Residential Inside PFA	248	59.3%					
Residential Outside PFA	114	27.3%					
Non-Residential Inside PFA	40	9.6%					
Non-Residential Outside PFA	16	3.8%					
Total	418	100%					
Residential Inside MGA/DGA	254	60.8%					
Residential Outside MGA/DGA	108	25.8%					
Non-Residential Inside MGA/DGA	41	9.8%					
Non-Residential Outside MGA/DGA	15	3.6%					
Total	418	100%					

Map 13: Building Permits Issued



U&O Certificates by Election District & Municipality

Table 17 shows new Use & Occupancy Certificates issued by category in Carroll County during 2022. Certificates were broken down by apartment (multi-family), residential (single-family), residential improvement, commercial and industrial, commercial, and industrial improvement, and farm. The farm category generally refers to buildings constructed that are associated with the function of an agricultural operation (i.e. a greenhouse, silo, barn, or shed). The residential improvement category pertains to the modification of residential properties, such as the addition of a deck or the construction of a sunroom. The commercial and industrial improvement category refers to renovations or change of use within an existing site.

Table 17 – Carroll County New U&Os 2022						
Election District / Municipality	Apartment	Residential	Residential Improvement	Commercial & Industrial	Commercial & Industrial Improvement	Farm
ED 1	0	0	25	6	3	1
Taneytown	0	156	83	1	11	0
ED 2	0	6	49	0	1	4
ED 3	0	11	55	0	2	0
ED 4	0	19	181	6	7	1
ED 5	0	7	242	2	33	0
Sykesville	0	61	83	1	5	0
ED 6	1	17	99	2	10	1
Manchester	0	5	39	1	4	0
ED 7	0	27	184	1	29	2
Westminster	35	40	128	4	49	0
ED 8	0	2	95	0	5	0
Hampstead	2	1	45	2	9	0
ED 9	0	14	103	1	1	1
ED 10	0	5	11	2	1	2
ED 11	0	2	21	0	0	3
New Windsor	0	65	25	0	3	1
ED 12	0	0	2	2	0	0
Union Bridge	0	0	6	1	5	0
ED 13	0	3	57	1	0	0
Mount Airy*	0	22	56	1	18	0
ED 14	2	18	150	4	16	1
Total	40	483	1762	<i>38</i>	216	17

Source: Carroll County Department of Technology Services

^{*}Includes Carroll County and Frederick County

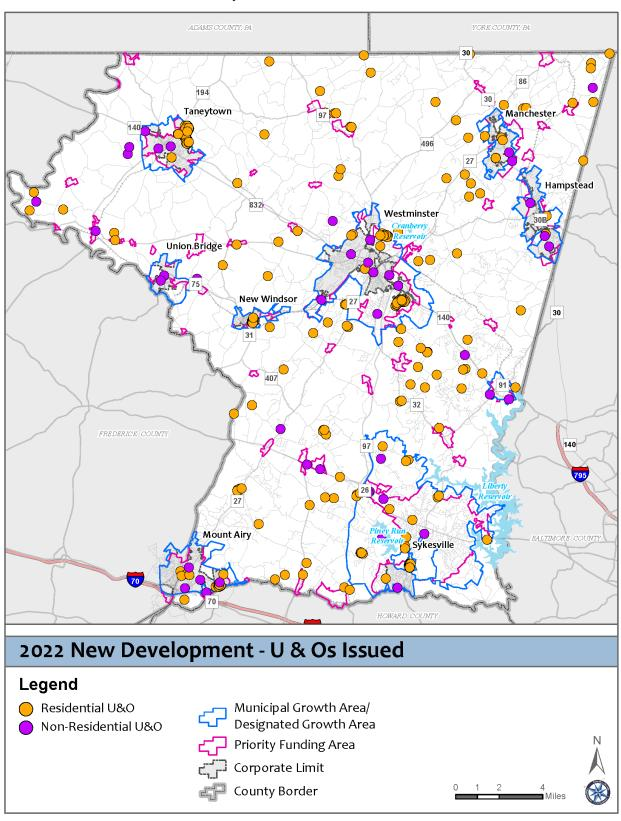
New U&O Certificates by PFA & DGA

The total number of residential and non-residential U&Os issued within PFAs and MGA/DGAs for new construction in 2022 was 578. This includes U&Os issued within the Municipalities. Table 18 presents the total residential and non-residential U&Os issued and provides the percentage of each that occurred inside and outside PFAs and MGA/DGAs. The locations of the U&Os issued in relationship to PFAs and MGA/DGAs can be seen on Map 14 on Page 42.

Table 18 – New Use & Occupancy C by PFA & MGA/DG 2022		Issued
Area	Totals	Total %In / %Out
Residential Inside PFA	402	69.55%
Residential Outside PFA	121	20.93%
Non-Residential Inside PFA	38	6.57%
Non-Residential Outside PFA	17	2.94%
Total	578	100%
Residential Inside MGA / DGA	407	70.42%
Residential Outside MGA / DGA	116	20.07%
Non-Residential Inside MGA / DGA	36	6.23%
Non-Residential Outside MGA / DGA	19	3.29%
Total	578	100%

Source: Carroll County Department of Technology Services

Map 14: New U&O's Issued



Net Residential Density & Floor Area Ratio (FAR)

Net Density of residential development (dwelling units/acre) was calculated based on the average number of dwellings per net lot acre for the new lots created on residential parcels. The net lot acreage is based on the buildable portion of the lot (minus open space, stormwater management, roads, etc.) Non-residential density was determined using the Floor Area Ratio (FAR) of non-residential parcels approved in 2022. Floor area ratios were derived from comparing the square footage of building space with the square footage of the lot (i.e. building square footage divided by square footage of lot). Table 19 provides the number of dwelling units/acre and the FAR inside and outside PFAs, as well as inside and outside MGA/DGAs. Resubdivisions of parcels or lots and redevelopment sites that are not substantive in nature are not included in the net density numbers, only new construction. Figures 1 and 2 illustrate how these calculations were made. Only new development on raw land was considered for these calculations. Additions, amended plans, and upgrades were not included.

Та	ble 19 – Net Density of New Gro By PFA & MGA/DGA 2022	owth
	Residential Dwellings Units	Non-Residential
Area	per Net Acre	Floor Area Ratio (FAR)
Inside PFA	3.749	0.166
Outside PFA	0.541	0.066
Inside MGA/DGA	3.168	0.155
Outside MGA/DGA	0.524	0.150

Source: Town of Mount Airy, Town of Sykesville, City of Taneytown, Town of Union Bridge, City of Westminster, Carroll County Bureau of Development Review, Carroll County Department of Planning

Site Boundary

8 Dwelling Units (DU'S) 40 Acre Site 36.4ac Required Open Space 3.6ac of Land Available for Development (Net Buildable Area)

= 2.2 DU'S/AC Net Density

NET DENSITY

Source: New Castle County, DE

Figure 1

8 DU'S

3.6 Acres

FLOOR AREA RATIO

Source: San Francisco State University Campus Master Plan

Figure 2

Development Capacity Analysis (Buildable Land Inventory)

Residential Development Capacity

Carroll County estimated future residential development potential by conducting an inventory of buildable parcels. Every parcel, both in municipalities and unincorporated areas, that was zoned for residential, agricultural, or conservation uses was examined, and its development potential calculated. Development potential included houses that could be built on unimproved lots, as well as on new lots that could be created from parcels through subdivision. Various factors influenced the lot yield, including easements, ownership, and certain environmental features. Future household estimates were based on the number of potential lots generated from the Buildable Land Inventory calculations. Originally created in 2005, the inventory is updated annually.

Potential residential development (lots) is based on current zoning only for the 2022 Annual Report. This is a change from previous methodology which used the 2000 Carroll County Master Plan land use designation and the most recently adopted comprehensive plans for each jurisdiction to create a hybrid land use / zoning tabulation. Once new zoning categories are implemented, in accordance with the new future land use designations of the 2014 Carroll County Master Plan (with 2019 Amendments), the hybrid approach will be used once again.

Table 20	- Potential Reside	ential Lots by PFA 2022	& MGA/DGA	
	PI	FA	MGA	/ DGA
Area	Potential Lots as of 12/31/22	% of PFA Total	Potential Lots as of 12/31/22	% of PFA Total
Finksburg	21	0.3%	34	0.4%
Freedom (Sykesville Excluded)	1,859	25.2%	2726	32.8%
Sykesville	124	1.7%	185	2.2%
Hampstead	722	9.8%	740	8.9%
Manchester	592	8.0%	535	6.4%
Mount Airy (CC only)	361	4.9%	356	4.3%
New Windsor	124	1.7%	143	1.7%
Taneytown	475	6.4%	554	6.7%
Union Bridge	768	10.4%	774	9.3%
Westminster	2,110	28.6%	2273	27.3%
Rural Villages	210	2.9%	n/a	n/a
Total	7,366	100.0%	8,320	100.00%

Source: Carroll County Department of Land and Resource Management

As seen in Table 20, an additional **7,366** lots could potentially be developed within all PFAs combined. An additional **11,566** lots could potentially be developed outside of PFAs as seen in Table 21.

When the numbers for existing residential and potential lots are combined, the distribution of lots at "build-out" can be estimated. The *36,566* existing residential lots within PFAs combined with the *7,366* potential developable residential lots within PFAs would yield a total of *43,932* lots within the PFAs at build out. Outside

of the PFAs, the **29,663** existing residential lots would combine with the **11,566** potential developable residential lots to create **41,229** total residential lots outside of the PFAs at build-out. This represents a grand total of **85,161** residential lots, **51.6** percent of which would be inside the PFAs and **48.4** percent of which would be outside. These figures are presented in Table 22 and shown on Map 15 on Page 46.

Similarly, the **37,035** existing residential lots within MGA/DGAs combined with the **8,320** potential developable residential lots within MGA/DGAs would yield a total of **45,355** lots at build-out. Outside of MGA/DGAs, the **29,194** existing residential lots would combine with the **10,612** potential developable residential lots to create **39,806** total residential lots outside of the MGA/DGAs at build-out. This also represents a grand total of **85,161** residential lots, **53.3** percent of which would be inside the MGA/DGAs and **46.7** percent of which would be outside.

			opable Residentia -As & MGA/DGAs 2	
	PF/	4		MGA / DGA
Area	Potential Lots as of 12/31/22	% of County Total	Potential Lots as of 12/31/22	% of County Total
Total Inside	7,366	38.9%	8,320	43.9%
Total Outside	11,566	61.1%	10,612	56.1%
Total	18,932	100.0%	18,932	100.00%

Includes Rural Villages

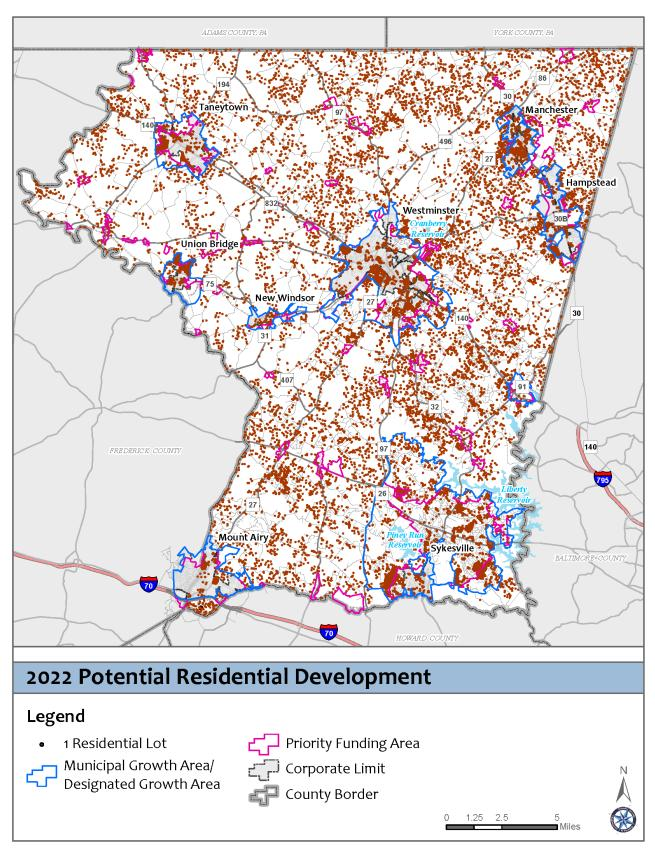
Source: Carroll County Department of Land & Resource Management

Table 22	•	and Potential De y PFAs & MGA/Do 2022	•	Residential Lots
Area	Existing Units	Potential Lots	Totals	Total % In / % Out
Inside PFA	36,566	7,366	43,932	51.6%
Outside PFA	29,663	11,566	41,229	48.4%
Total	66,229	18,932	85,161	100.00%
Inside MGA / DGA	37,035	8,320	45,355	53.3%
Outside MGA / DGA	29,194	10,612	39,806	46.7%
Total	66,229	18,932	85,161	100.00%

Source: Carroll County Department of Land and Resource Management

It should be noted that the estimates for potential lots in most cases assume one dwelling unit per lot, and do not necessarily account for the potential for multi-family, age-restricted, or other similar higher-density development allowed under zoning regulations. The estimates of potential lots do reflect the water and sewer capacity constraints that exist within the PFAs or MGAs/DGAs. The adoption of TIERs had an impact on the total number of potential lots.

Map 15: Buildable Land Inventory (Residential)



Non-residential Development Capacity

Potential non-residential development is based on adopted zoning categories that fall into the categories of commercial/business, industrial, and employment campus. The data in Table 23 show the potential developable non-residential acreage within each PFA and MGA / DGA. Table 24 shows the percentage distribution for potential developable non-residential acreage inside and outside PFAs and MGAs / DGAs. All acreages are an estimate of what is potentially buildable. The estimate of potential developable non-residential acreage does not reflect the water and sewer capacity constraints that exist within the PFAs or MGA / DGAs. Map 16 on Page 48 indicates the location of potential non-residential development.

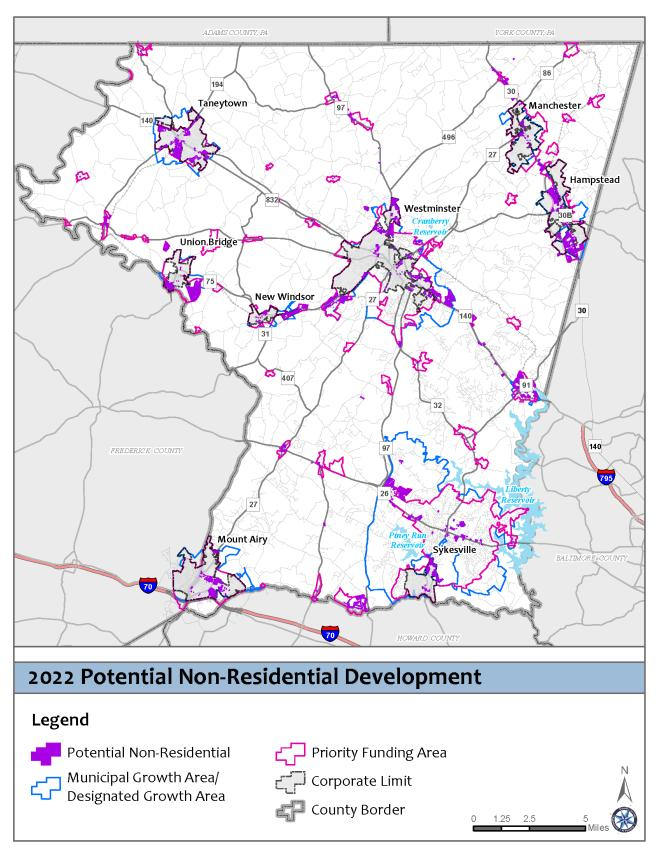
	Developable Non-Re by PFA & MGA/DGA 2022	sidential Acreage
Area	PFA	MGA / DGA
Finksburg	166	184
Freedom	399	438
Sykesville	93	132
Hampstead	406	342
Manchester	53	53
Mount Airy	262	262
New Windsor	118	118
Taneytown	328	329
Union Bridge	284	284
Westminster	585	714
Rural Villages	192	N/A
Other PFAs	196	N/A
Total Inside	3,082	2,856
Total Outside	454	680
Total	3,536	3,536

Source: Carroll County Department of Land and Resource Management

Tabl		tential Developable N by PFA & MGA/DGA 2022	on-Residential Acreage	
Area	Existing Acreage	Potential Acreage	Totals	Total % In / % Out
Inside PFA	3,996	3,082	7,078	84%
Outside PFA	901	454	1,355	16%
Total	4,897	3,536	8,433	100%
Inside MGA/DGA	3,771	2,856	6,627	79%
Outside MGA/DGA	1,126	680	1,806	21%
Total	4,897	3,536	8,433	100%

Source: Carroll County Department of Land and Resource Management

Map 16: Buildable Land Inventory (Non-Residential)



Locally Funded Agricultural Land Preservation

Agricultural Land Preservation

Total agricultural land preserved in Carroll County in 2022 was 892 acres (Table 17). Total funding for easement acquisition in Fiscal Year 2022, as seen in Tables 25 & 26, was \$7,067,112, of which \$4,173,233 dollars were County funds. Other sources of funding for County easements may come from Maryland Agricultural Land Preservation Foundation (MALPF) and the Rural Legacy Program, which are state easements programs.

Carroll County has been actively working to preserve agricultural land since the Maryland Agricultural Land Preservation Foundation (MALPF) program first began purchasing easements in 1979. As of June 2022, a total of 77,487 acres were permanently preserved in Carroll County by a recorded deed of easement. While the vast majority of preserved land put under easement in the County is through MALPF, other state and County land preservation programs also contribute. The County easement program and the state's Rural Legacy Program both acquire easements through purchase. MET and CCLT accept donated easements that in turn may provide potential property and income tax credits and/or deductions for the donors. Map 17 on Page 50 shows the location of newly acquired easements in Fiscal Year 2022, as well as previously existing easements.

		Tak	ole 25 – A	~	l Easemen 22	t Acquisit	ion		
MA	LPF	Rural	Legacy		County ment	Land Easei			tal grams)
Farms	Acres	Farms	Acres	Farms	Acres	Farms	Acres	Farms	Acres
8	513	1	82	5	297	0	0	14	892

Source: Carroll County Agricultural Land Preservation Program

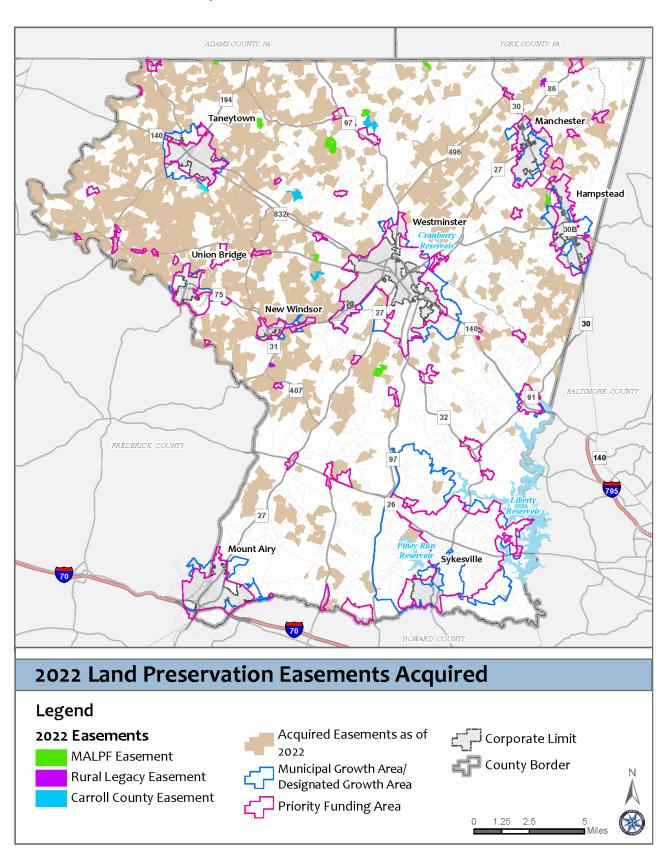
	al Funding for Agricultural I ty Agricultural Land Preser Fiscal Year 2022	
County Funding	State Funding*	Total FY 2022 Funding
\$4,173,233	\$2,893,878.85	\$7,067,112

Source: Carroll County Agricultural Land Preservation Program

^{*} Approximate State Funding

Locally Funded Agricultural Land Preservation

Map 17: Land Preservation Easements



Locally Funded Agricultural Land Preservation

Non-Agricultural Land Preservation

Table 27 shows the types and total number of conservation easements and associated acreage that were not related to agricultural land preservation.

Table 27– Non-Agri	cultural Conservation	on Easements
	2022	
Type of Easement	# of Easements	Acres
Floodplain	2	10.1
Forest Conservation	23	111.5
Water Resource	3	5.4
Total	28	127.0

Source: Carroll County Bureau of Resource Management

Floodplain Easements

During the plan approval stage for a development, the developer commits to providing a Floodplain Easement, where applicable, in order to meet the requirements of the Carroll County Floodplain Management Ordinance passed in April 2004.

Forest Conservation Easements

During the plan approval stage for a development, the developer commits to providing a Forest Conservation Easement, where applicable, in order to meet the requirements of the Carroll County Forest Conservation Ordinance passed in December 1992.

Water Resource Easements

When land is developed, one of Carroll County's requirements for approval is a permanent Water Resource Protection Easement along any stream(s). This requirement is found in the Carroll County Water Resource Management Chapter 154 of the County Code adopted in 2004.

State Land Use Goal: Land Use Article (2009)

The "Smart, Green, and Growing – Annual Report – Smart Growth Goals, Measures, and Indicators and Implementation of Planning Visions" legislation (SB 276/HB 295) established a statewide land use goal "to increase the current percentage of growth located within the priority funding areas and to decrease the percentage of growth located outside the priority funding areas."

HB 1257 (2012)

This legislation required additional information to be included in a local jurisdiction's Annual Reporting, most notably:

- Requiring the annual report to state whether changes in development patterns are consistent with specified approved plans;
- Ensures consistency between a jurisdiction's comprehensive plan and implementation mechanisms;
- Require a jurisdiction's comprehensive plan to include all required plan elements as of each ten-year comprehensive plan review.

Local Land Use Goal: Requirement & Purpose

Local jurisdictions are now required to develop a goal toward achieving the statewide goal. Progress toward achieving the local land use goal is to be described in an annual report that also tracks changes in development patterns and policies and reports on five smart growth measures and indicators.

Local land use goals are to be established and reported to the Maryland Carroll County Department of Planning in the County's annual report. The state intends for the goals to be used to set policy as it is related to the location, timing, and funding for growth, infrastructure, land preservation, and resource protection. Therefore, it should be incorporated in a jurisdiction's comprehensive plan. The annual reports are intended to measure progress towards achieving the goal on a yearly basis. Each time the County Master Plan is reviewed, the progress indicated in the annual reports can be used to make adjustments to the goal and/or the mechanisms put in place to achieve it.

Local Land Use Goal

2014 Carroll County Master Plan

The most recently Adopted Master Plan's primarily land use vision is accomplished via the following strategy: "...facilitate development in appropriate areas, including the designated growth areas, thereby protecting and conserving agricultural and environmental resource areas, preserving open space, and providing public facilities and services efficiently and cost-effectively." As the result of land uses and zoning policies working in concert with this strategy, the County has recently seen 56 to 78 percent of new residential development inside the County's DGA since 2017. The Planning Department anticipates that these trends will continue in the County as development has remained relatively stagnant after 2017.

2014 Carroll County Master Plan





Adoptedby the Board of County Commissioners
February 26, 2015

Amendment Adopted January 2, 2020

Appendices (Certification Letters w/reports)

Town of Hampstead Certification Letter

Council Members: Diane Barrett Deborah Painter Wayne H. Thomas David Unglesbee Benjamin Zolman

Christopher M. Nevin Mayor



Tammi Ledley Town Manager 1034 S. Carroll Street Hampstead, MD 21074 410-239-7408 Tel 410-239-6143 Fax Hampstead@carr.org www.hampsteadmd.gov

February 22, 2023

Office of the Secretary Maryland Department of Planning 301 W. Preston Street, Suite 1101 Baltimore, Maryland 21201-2305 Attn: David Dahlstrom, AICP

RE: Carroll County 2022 Annual Report

Dear Mr. Dahlstrom:

Pursuant to the requirements of the Land Use Article § 1-207 of the Annotated Code of Maryland, the Town of Hampstead Planning and Zoning Commission has approved the requested 2022 Annual Report data for submittal as presented on February 22, 2023 to be included in the Carroll County 2022 Annual Report. Data related to development measures and indicators, as required in the Land Use Article § 1-208, are also to be included.


We are participating in the development of the report by providing data to be incorporated in the report that accurately reflects planning and development activities within our jurisdiction. Upon the completion of the report, the jointly developed report should incorporate the required summary of activities and highlights for the Carroll County Planning & Zoning Commission, as well as for Planning Commissions of the County's eight participating municipalities into one unified document.

If you have any questions concerning the report or its contents, please contact the Carroll County Department of Planning at (401)386-5145.

Sincerely,

Planning Commission Chairperson

Town of Hampstead Report



Town of Manchester Certification Letter



TOWN OF MANCHESTER (410) 239-3200 FAX (410) 239-6430 RYAN M. WARNER, MA YOR

January 17, 2023

Office of the Secretary Maryland Department of Planning 301 W. Preston Street, Suite 1101 Baltimore, Maryland 21201-2305 Attn: David Dahlstrom, AICP

RE: Carroll County 2022 Annual Report

Dear Mr. Dahlstrom:

Pursuant to the requirements of the Land Use Article § 1-207 of the Annotated Code of Maryland, the Town of Manchester Planning Commission has approved the requested 2022 Annual Report data for submittal as presented on January 17, 2023 to be included in the Carroll County 2022 Annual Report. Data related to development measures and indicators, as required in the Land Use Article § 1-208, are also included.

We are participating in the development of the report by providing data to be incorporated in the report that accurately reflects planning and development activities within our jurisdiction. Upon the completion of the report, the jointly developed report is to incorporate the required summary of activities and highlights for the Carroll County Planning & Zoning Commission, as well as for Planning Commissions of the County's eight participating municipalities into one unified document.

If you have any questions concerning the report or its contents, please contact the Carroll County Department of Planning at (401)386-5145.

Sincerely,

Henry Leskinen, Chairperson Planning & Zoning Commission

3337 VICTORY STREET P.O. BOX 830 MANCHESTER, MARYLAND 21102

Town of Manchester Report

	Annual Report 2022 - Town of Manchester –				2. Did	any new <u>non-residenti</u> es, please list:	ial site plans receive <u>fi</u>	nal approval	from Plannin	g Commission	n in 2022 ?	ПΥ	es ☑ No	2
Were any new comprehensive pla	n or plan elements adopted?	No			Co	unty	Type of Non residential Developmen	Plan Area Approved	Gross Floor Area of Building ²	Lot Buildable Land Area (Square feet) ³	Zoning		Block/ Grid# Par	
If yes to either #1 or #2 above, ple	ase list:				-	, warne	Approved	(Gross Acres)	(Square Feet)	reetj	Zoning	Wap #	Grid # Par	Cerw
Resolution# adopted Sum	mary of main concepts													
Subdivision & Site Plan Approva	de													
	ons receive <u>final approval</u> from Planning Comr	nission in 2022? Yes	₩ No											
County File # Name	Total Site Plan Area Approved (Gross Acres) Total Site Plan W of New Units/ Land Area Units/ Lots Dwellings (Square feet)	Zoning N	Block/ Sap# Grid# Parcel#											
					² GROSS Gross F	FLOOR AREA is the sum oor Area = Floor Area of	of the floor area (typic 1st Story + Floor Area	illy measured of 2nd Story	between the e	xterior walls) bove the grou	of each story. Ind			
rights-of way, wetlands and watercourse	ion of a development site where construction can s, and other constraints would not be included. creel Depth) – Square feet of undevelopable land		ur – so public streets an	d	3 LOT BU rights-o Buildab	JILDABLE LAND AREA is if f way, wetlands and wate le Land Area = (Parcel W	that portion of a develop ercourses, and other cor lidth x Parcel Depth) – S	oment site wh straints would quare feet of	ere constructi I not be includ undevelopabl	on can legally a led. e land (if appli	and reasonably o	occur – so p litan Coun	oublic streets a	and
	1								2					
oning Map & Text Amendmen	<u>ts</u>			3	Facilit	les								
 Were there any <u>annexations</u>? If yes, please list: 	□ Yes ▼ No			//	1. We	re there new <u>roads</u> or s	substantial changes in	roads or oth	er transporta	tion facilities	? □ Ye	es 🔽 N	lo	
Date Resolution adopted number Nam	e	Current (new) zoning		Ro	ad Name	From	То			Type of Cha	ange		
2. Were there any <u>amendments to the</u>	ne zoning map? □ Yes ☞ No					s there development th	nat was modified due	to <u>APFO restr</u>	ictions?	□ Yes ■	7 No			
If yes, please list and provide map						es, please list: Location of the restriction Infrastructure affected by)							
adopted Resolution number	Description of change		Parcel #			The proposed resolution Estimated date for resolv Date a restriction was lift	of the restriction (if avail	able) ilable)						
					•	Terms of the resolution to re there <u>new parks</u> or p	hat removed the restricti	on Yes ▽	No					
. Were there any <u>text amendments</u>	? □ Yes ☑ No			_	If y	es, please list:	Location			ion of changes				
Date adopted Resolution number	Description of change				74	K Maille	Location		Descripti	on or changes				
	3								4					
								. 4						
	Other Char	ges in Development	Patterns											
	1. Where th	ere <u>PFA amendments</u> ?	□ Yes ▼ No											
	If yes, ple	ase list: mendment	Summary of amen	dment		Pre	ovide map							
	346 010		.,				Attached Attached							

2022 | Annual Report

Town of Mount Airy Certification Letter

LARRY HUSHOUR Mayor

JASON M. POIRIER Council President



Council Members
PAMELA M. REED
Secretary

KARL L. MUNDER LYNNE P. GALLETTI STEPHEN L. DOMOTOR

February 24, 2023

Office of the Secretary Maryland Department of Planning 301 West Preston St, Suite 1101 Baltimore, MD 21201 Attn: Mr. David Dahlstrom, AICP

RE: Carroll County 2022 Annual Report

Dear Mr. Dahlstrom:

Pursuant to the requirements of the Land Use Article § 1-207 of the Annotated Code of Maryland, the Town of Mount Airy of Mount Airy's Planning Commission has approved the Carroll County 2022 *Annual Report data* on February 24, 2022. To be included in the Carroll County 2022 Annual report. Data related to development measures and indicators, as required in the Land Use Article § 1-208, are also included in the document.

We participated in the development of this report and provided the incorporated data that accurately reflect planning and development activities within our jurisdiction. This jointly developed report incorporates the required summary of activities and highlights for the Carroll County Planning & Zoning Commission and Planning Commissions of the County's eight participating municipalities into one unified document.

If you have any questions concerning this report or its contents, please contact the Carroll County Department of Planning at (410) 386-5145.

Kenphill, Charwoman

Sincerely,


Roxanne Hemphill, Chairwoman

Town of Mount Airy Planning Commission

c: file

P.O. Box 50, Mount Airy, MD 21771
Telephone: (301) 829-1424 • Fax: (301) 829-1259
Email: town@mountairymd.gov • Web Page: www.mountairymd.gov

Town of Mount Airy Report



Town of New Windsor Certification Letter

February 27, 2023

Office of the Secretary Maryland Department of Planning 301 W. Preston Street, Suite 1101 Baltimore, Maryland 21201-2305 Attn: David Dahlstrom, AICP

RE: Carroll County 2022 Annual Report

Dear Mr. Dahlstrom:

Pursuant to the requirements of the Land Use Article § 1-207 of the Annotated Code of Maryland, the Town of New Windsor Planning Commission has approved the requested 2022 Annual Report data for submittal as presented on 02/27/23 to be included in the Carroll County 2022 Annual Report. Data related to development measures and indicators, as required in the Land Use Article § 1-208, are also to be included.

We are participating in the development of the report by providing data to be incorporated in the report that accurately reflects planning and development activities within our jurisdiction. Upon the completion of the report, the jointly developed report should incorporate the required summary of activities and highlights for the Carroll County Planning & Zoning Commission, as well as for Planning Commissions of the County's eight participating municipalities into one unified document.

If you have any questions concerning the report or its contents, please contact the Carroll County Department of Planning at (401)386-5145.

Sincerely,

Mark J. Schultz

Town of New Windsor Planning Commission Chair

Town of New Windsor Report

				wn of New	ort 2022 Windsor –						if yes,	please	list:				g Commission			Yes 1/1	
any i	sive Plans & I	isive plan o	r plan element	s adopted?	⊏ Yes ⊓r	No .					Count	ty N	łame	Type of Non- residential Development Approved	Plan Area Approved	Gross Floor Area of Building' (Square Feet)	Lot Buildable Land Area (Square feet)	Zoning	Man	Block/	P
there to eit	any <u>amendme</u> ther #1 or #2 ab	nts to the ove, please	omprehensive list:	plan or plan	elements?	Yes √No						ľ			manage	-quit ryel)					Ė
lution	Date # adopted	Summa	ry of main conc	epts								Ŧ									F
																					-
														L	L		L			.1	L.
ion.	& Site Plan A	pprovals																			
ny ne , plea:	w <u>Residential Si</u> se list:	abdivisions	receive <u>final a</u>	oproval from i	lanning Comn	ission in 2022	? T Yes	√ No	0												
tv		Ţ	otal Site Plan	of # of New	Lot Buildable			Bloc	ob f												
-	Name		iross Acres) Lo		(Square feet) ¹	Zoning	Ma	ap# Gric		rcel #											
								-													
									1												
											GROSS FL Gross Floor	OOR AI Area =	REA is the sum of the flo Floor Area of 1st Story	oor area (typical + Floor Area of	y measured b 2nd Story f	etween the e or all floors al	xterior walls) o sove the grou	of each stor	γ.		
DABL	E LAND AREA is I etlands and wate	hat portion	of a developme	nt site where co	enstruction can	legally and reasi	onably occu	ır – so pu	iblic stre	eets and	3 LOT BUILD	DABLE L	LAND AREA is that porti	on of a develop	nent site whe	re constructio	n can legally a		bly occur – s	public str	eets
and a	Area = (Parcel W	dth x Parce	Depth) – Squar	re feet of unde	velopable land	if applicable)1					rights-of wa	ay, wetl	lands and watercourses ea = (Parcel Width x Par	and other cons	traints would	not be include	ed.				
	& Text Amer		v = h								Facilities									۷.	
there	any annexatio		Yes √No								1. Were If yes,	there r please		ial changes in r		er transporta	tion facilities		⊤Yes ⊽	No	
there	any <u>annexatio</u> se list:		Yes √⁄No				Current (ne	ew) zonis	ng		1. Were	there r please	: list:	ial changes in r	oads or othe	er transporta	tion facilities		Yes To	No.	
e there s, pleas	any annexatio se list:	ns? r	Yes √No				Current (ne	ew) zonii	ng		1. Were If yes,	there r please	: list:	ial changes in r		er transporta	tion facilities			/No	
e there i, pleas e pted	any <u>annexatio</u> e list: Resolution number	ns?					Current (ne	ew) zonis	ng		1. Were If yes, Road	there r please Name	From		To			Туре о		Two	
e there s, pleas e pted	any annexatio se list:	Name		⊢ Yes	ſ/No		Current (ne	ew) zonii	ng		1. Were If yes, Road 2. Was th ff yes,	there r please Name here de please	From From Evelopment that was a list:		To		TYes fi	Туре о		/No	
there, pleas	any <u>annexatio</u> se list: Resolution number any <u>amendme</u>	Name			Γ/Nο		Current (ne		ng		2. Was the fixes, Loo infinite 1. Were 1. Was 1. Was 1. Infinite 1. The fixes, 1. The fi	there riplease Name here de please cation or rastructi	evelopment that was a bist: of the restriction ture affected by the restriction that was a bist:	modified due to	To PPFO restr			Туре о		Theo	
there pleas ted there pleas	any <u>annexatio</u> se list: Resolution number any <u>amendme</u> se list and provi	Name	oning map?		ГЛю		Current (na				1. Were if yes, Road 2. Was the figure of	Name Name here de please cation o rastructie propo timated te a res	evelopment that was a list: of the restriction ture affected by the restriction seed resolution of the residence of the restriction was lifted (If app	modified due to	APFO restr			Туре о		No.	The first sales
there pleas	any <u>annexatio</u> se list: Resolution number any <u>amendme</u> se list and provi	Name	oning map?		ГЛю		Current (na				1. Were If yes, Road 2. Was the figure of	Name Name here de please cation o rastructie propo- timated te a res	evelopment that was a list: evelopment that was it list: of the restriction ture affected by the restriction cate for resolving the restriction vasified (if app the resolving that remove the removement of the resolving that remove the removement of the removemen	modified due to iction striction (if availa striction (if availa licable) red the restriction	APFO restr	ictions?		Туре о		rivo	
there, please there ther	any <u>annexatio</u> se list: Resolution number any <u>amendme</u> se list and provi	Name Name Name nts to the ade map:	oning map?	hange	r⁄No		Current (nd				1. Were If yes, Road 2. Was the figes, Loci Infinite Est Day 3. Were If yes,	Name Name Name Name Name Name Name Name	evelopment that was a serior of the restriction true affected by the restriction true affected by the restriction date for resolution of the restriction was lifted (if appendix of the resolution that remove the removement of the resolution that remove the removement of the	modified due to iction striction (if availa striction (if availa licable) red the restriction	APFO restr	ictions?		Туре о		No.	
there	any annexatio te list: Resolution number any amendme te list and provi Resolution num According to the stand provi Resolution num any text amen Ording according to the stand provi any text amen	Name Name nts to the adde map: mber	oning map? Description of o	change	ГЛю		Current (na				1. Were If yes, Road 2. Was th if yes, 1. Lots 1. Infa 1. Th 2. Est 3. Were tr 1 yes, Park If	Name Name Name Name Name Name Name Name	evelopment that was re- list: of the restriction ture affected by the restriction of the recovery to the restriction of the recovery t	modified due to iction iction iction (available) iction (if available) iction (if avail iction) iction (if avail iction) iction (if avail iction) iction	D APFO restr	ictions?	□ Yes fi	Type o		No.	
there there	any annexatio se list: Resolution number any amendme any lest amon Ordinauc Ordinauc Resolution number	Name Name Ints to the page of the page o	oning map? Description of Ves Description of	change No				Pı	arcel #	u.	1. Were If yes, Road 2. Was th if yes, 1. Lots 1. Infa 1. Th 2. Est 3. Were tr 1 yes, Park If	Name Name Name Name Name Name Name Name	evelopment that was re- list: of the restriction ture affected by the restriction of the recovery to the restriction of the recovery t	modified due to liction for the control of available lictoble lincolle lictoble lictoble lictoble lictoble lictoble lictoble lict	APFO restr	ictions?	□ Yes fi	Туре о		ÍNO .	
there there	any annexatio te list: Resolution number any amendme te list and provi Resolution num According to the stand provi Resolution num any text amen Ording according to the stand provi any text amen	Name Name Ints to the page of the page o	oning map? Description of o	change No			Current (m	Pı	arcel #	7-	1. Were If yes, Road 2. Was th if yes, 1. Lots 1. Infa 1. Th 2. Est 3. Were the yes, Park If yes,	Name Name Name Name Name Name Name Name	evelopment that was re- list: of the restriction ture affected by the restriction of the recovery to the restriction of the recovery t	modified due to liction for the control of available lictoble lincolle lictoble lictoble lictoble lictoble lictoble lictoble lict	D APFO restr	ictions?	□ Yes fi	Type o		1No	
there there	any annexatio se list: Resolution number any amendme any lest amon Ordinauc Ordinauc Resolution number	Name Name Ints to the page of the page o	oning map? Description of Ves Description of	hange No change Chap4es				Pı	arcel #	<i>z</i> .	1. Were If yes, Road 2. Was th if yes, 1. Lots 1. Infa 1. Th 2. Est 3. Were the yes, Park If yes,	Name Name Name Name Name Name Name Name	evelopment that was re- list: of the restriction ture affected by the restriction of the recovery to the restriction of the recovery t	modified due to liction for the control of available lictoble lincolle lictoble lictoble lictoble lictoble lictoble lictoble lict	APFO restr	ictions?	□ Yes fi	Type o		1No	
there there	any annexatio se list: Resolution number any amendme any lest amon Ordinauc Ordinauc Resolution number	Name Name Ints to the page of the page o	oning map? Description of Ves Description of	hange No change Chap4es				Pı	arcel #	T.	1. Were If yes, Road 2. Was th if yes, 1. Lots 1. Infa 1. Th 2. Est 3. Were the yes, Park If yes,	Name Name Name Name Name Name Name Name	evelopment that was re- list: of the restriction ture affected by the restriction of the recovery to the restriction of the recovery t	modified due to liction for the control of available lictoble lincolle lictoble lictoble lictoble lictoble lictoble lictoble lict	APFO restr	ictions?	□ Yes fi	Type o		No.	
there there	any annexatio se list: Resolution number any amendme any lest amon Ordinauc Ordinauc Resolution number	Name Name Ints to the page of the page o	oning map? Description of Ves Description of	hange No change Chap4es				Pı	arcel #	7	1. Were If yes, Road 2. Was th if yes, 1. Lots 1. Infa 1. Th 2. Est 3. Were the yes, Park If yes,	Name Name Name Name Name Name Name Name	evelopment that was re- list: of the restriction ture affected by the restriction of the restriction of the restriction of the restriction was lifted (if applied the resolution that remove the	modified due to liction for the control of available lictoble lincolle lictoble lictoble lictoble lictoble lictoble lictoble lict	APFO restr	ictions?	□ Yes fi	Type o		ÍNO .	
there there	any annexatio se list: Resolution number any amendme any lest amon Ordinauc Ordinauc Resolution number	Name Name Ints to the part of the part o	oning map? Description of Ves Description of	hange No change Chap4es				Pı	arcel #	74	1. Were If yes, Road 2. Was th if yes, 1. Lots 1. Infa 1. Th 2. Est 3. Were the yes, Park If yes,	Name Name Name Name Name Name Name Name	evelopment that was re- list: of the restriction ture affected by the restriction of the restriction of the restriction of the restriction was lifted (if applied the resolution that remove the	modified due to liction for the control of available lictoble lincolle lictoble lictoble lictoble lictoble lictoble lictoble lict	APFO restr	ictions?	□ Yes fi	Type o		/fec	
there pleas	any annexatio se list: Resolution number any amendme any lest amon Ordinauc Ordinauc Resolution number	Name Name Ints to the part of the part o	oning map? Description of Ves Description of	hange No change Chap4es				Pı	arcel #		1. Were If yes, Road 2. Was th if yes, 1. Lots 1. Infa 1. Th 2. Est 3. Were the yes, Park If yes,	Name Name Name Name Name Name Name Name	evelopment that was re- list: of the restriction ture affected by the restriction of the restriction of the restriction of the restriction was lifted (if applied the resolution that remove the	modified due to liction for the control of available lictoble lincolle lictoble lictoble lictoble lictoble lictoble lictoble lict	APFO restr	ictions?	□ Yes fi	Type o		/No	
there there	any annexatio se list: Resolution number any amendme any lest amon Ordinauc Ordinauc Resolution number	Name Name Ints to the part of the part o	oning map? Description of Ves Description of	hange No change Chap4es				Pı	arcel #	W.	1. Were If yes, Road 2. Was th if yes, 1. Lots 1. Infa 1. Th 2. Est 3. Were the yes, Park If yes,	Name Name Name Name Name Name Name Name	evelopment that was re- list: of the restriction ture affected by the restriction of the restriction of the restriction of the restriction was lifted (if applied the resolution that remove the	modified due to liction for the control of available lictoble lincolle lictoble lictoble lictoble lictoble lictoble lictoble lict	APFO restr	ictions?	□ Yes fi	Type o		/No	
there there	any annexatio se list: Resolution number any amendme any lest amon Ordinauc Ordinauc Resolution number	Name Name Ints to the part of the part o	oning map? Description of Ves Description of	hange No change Chap4es				Pı	arcel #	The state of the s	1. Were If yes, Road 2. Was th if yes, 1. Lots 1. Infa 1. Th 2. Est 3. Were the yes, Park If yes,	Name Name Name Name Name Name Name Name	evelopment that was re- list: of the restriction ture affected by the restriction of the restriction of the restriction of the restriction was lifted (if applied the resolution that remove the	modified due to liction for the control of available lictoble lincolle lictoble lictoble lictoble lictoble lictoble lictoble lict	APFO restr	ictions?	□ Yes fi	Type o		/No	

Town of Sykesville Certification Letter



Town of Sykesville

7547 Main Street, Sykesville, MD 21784 p: 410.795.8959 f: 410.795.3818 townofsykesville.org Town House

Stacy Link, Mayor Joe Cosentini, Town Manager Craig Weaver, Town Treasurer Kerry G. Kavaloski, Town Clerk

March 6, 2023

Office of the Secretary Maryland Department of Planning 301 W. Preston Street, Suite 1101 Baltimore, Maryland 21201-2305

Attn: David Dahlstrom, AICP

RE: Carroll County 2022 Annual Report

Dear Mr. Dahlstrom:

Pursuant to the requirements of the Land Use Article § 1-207 of the Annotated Code of Maryland, the Town of Sykesville Planning Commission has approved the requested 2022 Annual Report data for submittal as presented on March 6, 2023 to be included in the Carroll County 2022 Annual Report. Data related to development measures and indicators, as required in the Land Use Article § 1-208, are also included.

We are participating in the development of the report by providing data to be incorporated in the report that accurately reflects planning and development activities within our jurisdiction. Upon the completion of the report, the jointly developed report is to incorporate the required summary of activities and highlights for the Carroll County Planning & Zoning Commission, as well as for Planning Commissions of the County's eight participating municipalities into one unified document.


If you have any questions concerning the report or its contents, please contact the Carroll County Department of Planning at (401)386-5145.

Sincerely,

Phil Singleton

Planning Commission Chair

Town of Sykesville Report



Town of Taneytown Certification Letter

MAYOR AND CITY COUNCIL

Bradley J. Wantz Mayor

JUDITH K. FULLER

JAMES A. WIEPRECHT CITY MANAGER

BARRI R. AVALLONE
TREASURER

CLARA KALMAN



COUNCIL MEMBERS

DIANE A. FOSTER

DANIEL M. HAINES

LEROY (LEE) HAND IV ELIZABETH W. CHANEY

January 30, 2023

Office of the Secretary Maryland Department of Planning 301 W. Preston Street, Suite 1101 Baltimore, Maryland 21201-2305 Attn: David Dahlstrom, AICP

RE: Carroll County 2022 Annual Report

Dear Mr. Dahlstrom:

Pursuant to the requirements of the Land Use Article § 1-207 of the Annotated Code of Maryland, the City of Taneytown Planning Commission has approved the requested 2022 Annual Report data for submittal as presented on January 30, 2023, to be included in the Carroll County 2022 Annual Report. Data related to development measures and indicators, as required in the Land Use Article § 1-208, are also to be included.

We are participating in the development of the report by providing data to be incorporated in the report that accurately reflects planning and development activities within our jurisdiction. Upon the completion of the report, the jointly developed report should incorporate the required summary of activities and highlights for the Carroll County Planning & Zoning Commission, as well as for Planning Commissions of the County's eight participating municipalities into one unified document.

If you have any questions concerning the report or its contents, please contact the Carroll County Department of Planning at (410) 386-5145.

Sincerely,

/Janies Farker

Chairman Taneytown Planning Commission

tames Parker

17 E. BALTIMORE STREET • TANEYTOWN, MARYLAND 21787 (410) 751-1100 • Fax (410) 751-1608 website: www.taneytown.org

Town of Taneytown Report

mprehensive	Annual Report 2022 - City of Taneytown –				2. Did any new <u>non-residential site plans</u> receive <u>final approval</u> from Planning Commission in 2022? If yes, please list:								No	
Comprehensive Plans & Plan Elements (this would also include Tiers & Planning Areas) 1. Were any new <u>comprehensive plan or plan elements adopted?</u> \(\tilde{\triangle}\) Yes \(\tilde{\triangle}\) No 2. Were there any <u>amendments</u> to the comprehensive plan or plan elements? \(\tilde{\triangle}\) Yes \(\tilde{\triangle}\) No Hyes to either 3 or 2 doze on places list:					County File #	Name	Type of Non- residential Development Approved	Plan Area Approved (Gross Acres)	Gross Floor Area of Building ¹ (Square Feet)	Lot Buildable Land Area (Square feet)			Block/ # Grid#	
	Date If adopted Summary of main concepts			S-21- 009	Duffy Box	New building for cardboard recycling.	6.5529	16,430	105,455	Restricted Industrial	301	10	2321	
Resolution	auopteu	Juliniary of main concepts												
bdivision & S	Site Plan Ap	rovals												
	tesidential Sub	divisions receive final approval from Planning Commission in	n 2022? ₹ Yes											
County		Total Site Plan # of # of New Lot Buildable Area Approved New Units/ Land Area	Block/											
File # Nan	me ederick Street Cor	(Gross Acres) Lots Dwellings (Square feet) Zoning	Map # Grid # Parcel # own Business 300 0015 2329											
0017		DOUBL												
		t portion of a development site where construction can legally a			² GROSS FLOO Gross Floor An	R AREA is the sum of the ea = Floor Area of 1st St	floor area (typical ory + Floor Area of	ly measured l 2nd Story	between the of	xterior walls) bove the grou	of each story. ind			
		1			Buildable Land	Area = (Parcel Width x	Parcel Depth) – Sq	uare feet of i	andevelopabl 2	e land (if appli	cable) (Metrop	iolitan Cou	ncil, n.d.)	
				1.7										
ning Map & T	Text Amend	nents		-/	Facilities									
Were there any	y annexations	P Yes □ No			Were there If yes, plea	new <u>roads</u> or substa	ntial changes in n	oads or othe	r transportal	ion facilities	Р Г	res 🗷	No	
Date Res	solution				Road Nam		n	То			Type of C	hange		
8-24- 48 2022		Name Sewell Farm	Current (new) zoning R-10,000				NVC - C						P/C DC	
					1000000									
					2. Was there If yes, plea	development that wa	s modified due to	APFO restri	ctions?	Γ Yes F	F No			
Were there any If yes, please lis	ist and provide	to the zoning map? □ Yes □ No map:			Locatio	of the restriction								
Date adopted Re	d Resolution number Description of change Parcel II				 The pro 	icture affected by the re posed resolution of the ed date for resolving the	restriction (if availal	ole)						
					 Date a 	estriction was lifted (if a of the resolution that ren	policable)							
					3. Were then	new parks or park ch	anges?	Yes 「N	lo					
Were there any	y text amends	nents? ▼Yes 「No			If yes, plea		Location		Descripti	on of changes				
Date		NAME OF TAXABLE PARTY O		7	Bollinger P		3920 Fringer 8 Taneytown, N	toad ID 21787	Nature Par conditions	k, polinator ga	rden with walking the Taneytown	g trails. 10: Planning Co	2.29 acres. immission	Granted on June
adopted	Resolution nu 10-2022 Restrict General Busines	ed (e) allows other similar businesses and (3) Residential	(e) allows other similar businesses and (3) Residential		Roberts Mi	II Park	4501 Stumpto Taneytown, N	un Road	22,2022. Installation of fencing for a large and small dog park.					
12-12-2022		ent front Yard exceptions for corner lots. Allows for fencing and shed					Tamanteum L	ID 21797	installatio	of fencing for	a large and small	dog park.		

Town of Union Bridge Certification Letter

THE TOWN OF UNION BRIDGE

104 WEST LOCUST STREET UNION BRIDGE, MD 21791-0350

PHONE 410-775-2711 FAX 410-775-1095 UNIONBR@CARR.ORG



PERRY L. JONES, JR. MAYOR

MEMBERS OF COUNCIL
DONALD D. WILSON, PRESIDENT
LAURA CONAWAY
AMY K. KALIN
CHERI THOMPSON
EDGAR WENTZ

January 19, 2023

Office of the Secretary
Maryland Department of Planning
301 West Preston Street, Suite 1101
Baltimore, Maryland 21201-2305
Attn: David Dahlstrom, AICP

Re: Carroll County 2022 Annual Report

Dear Mr. Dahlstrom:

Pursuant to requirements of the Land Use Article, Sections 1-207 and 1-208 of the Annotated Code of Maryland, the Union Bridge Planning & Zoning Commission at its meeting on January 19, 2023, approved the inclusion of requested report data for The Town of Union Bridge within the Carroll County 2022 Annual Report.

As in prior years, we understand this one unified report will cover the Carroll County Planning & Zoning Commission as well as the planning and zoning commissions of the County's eight municipalities and will thereby reflect planning and development activities throughout the entire county.

Should you have any questions concerning the Report or its contents when submitted, please don't hesitate to contact the Carroll County Department of Planning at (401) 386-5145.

Sincerely,


Thomas Long,

Chairman, Union Bridge Planning & Zoning Commission

cc: Carroll County Planning Department; Tiffany Fossett

Appendices

Town of Union Bridge Report



Appendices

Town of Westminster Certification Letter



CITY OF WESTMINSTER, MARYLAND

www.westminstermd.gov

Community Planning and Development

56 West Main Street, Suite 1 Westminster, Maryland 21157 planning@westgov.com

March 16, 2023

Office of the Secretary
Maryland Department of Planning
301 W. Preston Street, Suite 1101
Baltimore, Maryland 21201-2305
Attn: David Dahlstrom, AICP

RE: Carroll County 2022 Annual Report

Dear Mr. Dahlstrom:

Pursuant to the requirements of the Land Use Article § 1-207 of the Annotated Code of Maryland, the City of Westminster Planning and Zoning Commission has approved the requested City of Westminster's 2022 Annual Report data for submittal, as presented on March 16, 2023, to be included in the Carroll County 2022 Annual Report. Data related to development measures and indicators, as required in the Land Use Article § 1-208, are also to be included.

The City of Westminster is participating in the development of the Carroll County 2022 Annual Report by providing data to be incorporated in the report that accurately reflects planning and development activities within our jurisdiction. Upon the completion of the Carroll County 2022 Annual Report, the jointly developed report should incorporate the required summary of activities and highlights of the Carroll County Planning & Zoning Commission, the City of Westminster Planning and Zoning Commission, as well as the Planning Commissions of the County's other seven participating municipalities into one unified document.

If you have any questions concerning the report or its contents, please contact the Carroll County Department of Planning at (401)386-5145.

Sincerely

Kevin W. Beaver, Chair

Lein W. Blaver

Planning and Zoning Commission

Appendices

Town of Westminster Report

2022 City of Westminster, Maryland Planning Annual Report Material



Prepared by the Westminster Department of Community Planning and Development

County File #	Name	Type of Non- residential Development Approved	Total Site Plan Area Approved (Gross Acres)	Gross Floor Area of Building ² (Square Feet)	Lot Buildable Land Area (Square feet) ⁵	Zoning	Map#	Block/ Grid#	Parcel #
5-20-0009	Valvoline Instant Oil Change	Commercial	0.49	2,108	21,630	B-Business	108	0008	2910
S-21-0016	Westminster Station Phase 2	Commercial	8.3380	41,698	363,203.28	B-Business	0105	0014	2759
S-21-0011	404 Malcolm Drive Medical Center	Commercial	3.87	40,000	168,577	8-Business	0046	0009	1187

Road Name	From	To	Type of Change	
North Chandler Drive	Cool Water Way	Dead end	New Road	
Blue Moon Lane	North Chandler Drive	719 Blue Moon Lane	New Road	
Cool Water Way	North Chandler Drive	Blue Moon Lane	New Road	
Stonegate Road	North Chandler Drive	Blue Moon Lane	New Road	
North Chandler Drive	Scarlet Sky Drive	Friendship Road	New Road	
Friendship Road	North Chandler Drive	Stonegate Road	New Road	
Scarlet Sky Drive	North Chandler Drive	Redwood Drive	New Road	
Redwood Dr	Scarlet Sky Drive	Dead End	New Road	
Starry Night Drive	Redwood Drive	70E Starry Might Delva	Nam Road	

Park Name	Location	Description of changes
King Park	Chase Street	Added additional lines to the tennis court to create pickleball courts
Westminster City Park	Longwell Avenue	Added additional lines to the tennis court to create more pickleball courts
Westminster Family Fitness Center	Longwell Avenue	Added indoor pickleball courts to gymnasium
Westminster Municipal Pool	Royer Road	Main Pool expansion and renovation. Remodeled community room

Annual Report 2022

Comprehensive Plans & Plan Elements (this would also include Tiers & Planning Areas)

Were any new <u>comprehensive plan or plan elements adopted?</u> □ Yes □ No
 Were there any <u>amendments</u> to the comprehensive plan or plan elements? □ Yes □ No
 if yes to either #1 or #2 above, please list:

	Date adopted	
Resolution#	adopted	Summary of main concepts

Did any new <u>Residential Subdivisions</u> receive <u>final approval</u> from Planning Commission in **2022?**
 ▼ Yes
 No If yes, please list:

County File #	Name	Total Site Plan Area Approved (Gross Acres)		# of New Units/ Dwellings	Lot Buildable Land Area (Square feet) ¹	Zoning	Map#	Block/ Grid #	Parcel #
FPL-22-1	Lot Five Section Two-Pine Knoll Development	2.492	2	1	108,551.52	R-10,000	46	14	1184

Zoning Map & Text Amendments

Date adopted	Resolution number	Name	Current (new) zoning
8/22/22	22-03	404 Malcolm Drive	B-Business
8/22/22	22-04	207 and 209 Greenwood Avenue	B-Business

2. Were there any <u>amendments to the zoning map</u>? ☐ Yes ☑ No If yes, please list and provide map:

Date adopted	Resolution number	Description of change	Parcel #

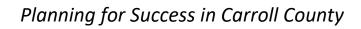
3. Were there any <u>text amendments</u>?

☑ Yes □ No

Date adopted	Resolution number	Description of change
8/22/22	Ordinance 942	Add microbreweries and pub breweries in certain zones 164-155.6

Other Changes in Development Patterns

Date of amendment	Summary of amendment	Provide map
		☐ Attached
		☐ Attached





Planning Annual Report Introduction

Planning Staff Review to County Planning Commission

July 20, 2023



Purpose of the Annual Report

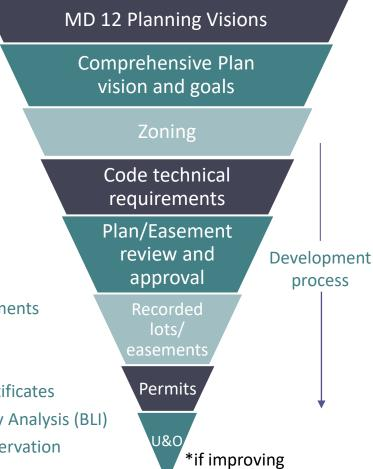
Required by State to report Planning/Development activity for the calendar year

- This report includes information for Carroll County and Municipal development information provided by all 8 municipalities
- Multiagency effort (p. vi)
- Based on the Land Use Article, development related activities are to be consistent with the local adopted plans and should implement the 12 State planning visions

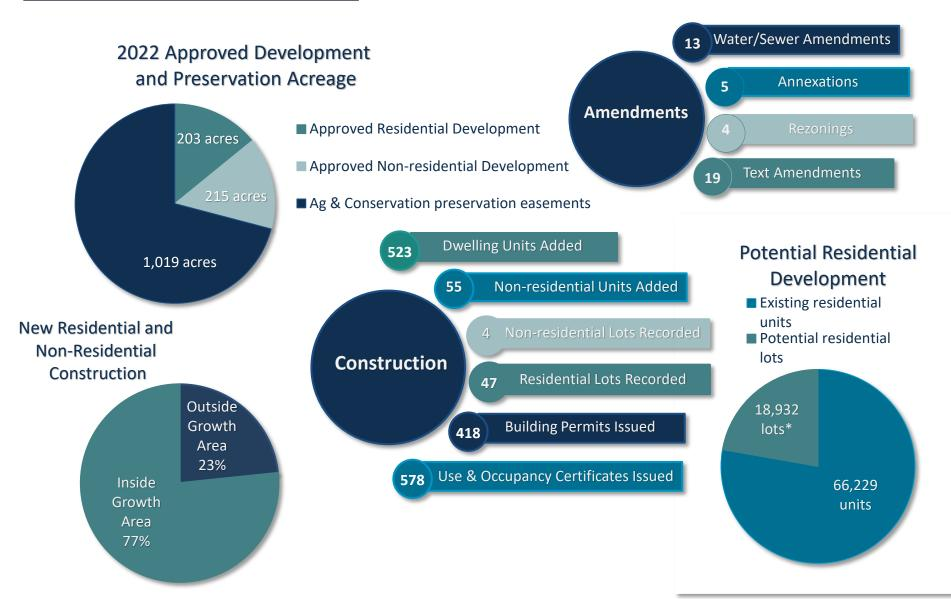


- Changes to Comprehensive Plans/ Plan Amendments
- Subdivisions/Site Plans Approved
- Zoning Map amendments
- Zoning Text amendments
- New or (improved) Schools, Roads, Parks

- Water/Sewer Amendments
- Recorded Lots
- Building Permits
- Use & Occupancy Certificates
- Development Capacity Analysis (BLI)
- Agricultural Land Preservation



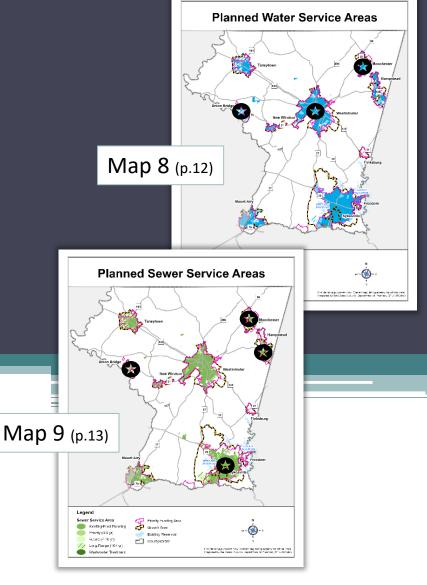
At-a-Glance (P. 2)





Pages 3 through 13 Maps 1-9 (pp. 5-13)

There were no new plans

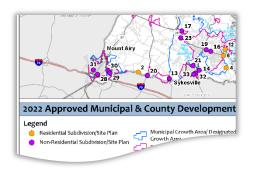


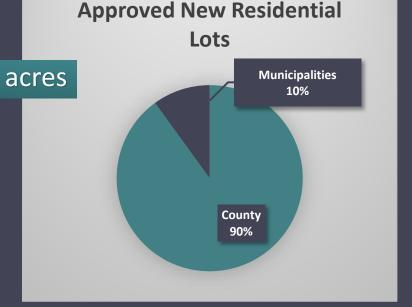
There were several amendments to the CC Water & Sewer Master Plan that became effective in 2022

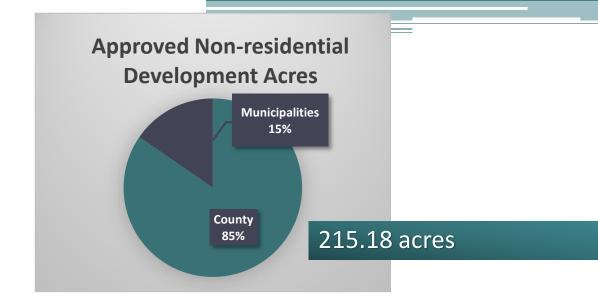
30 lots; 158 units; 202.7 acres

Site Plans and Subdivisions Approved

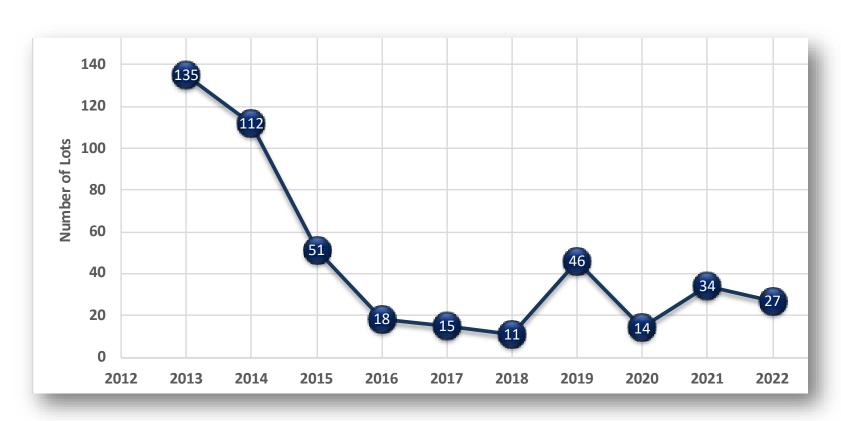
Pages 14 through 18 Tables 1-4 Map 10 (p.18)



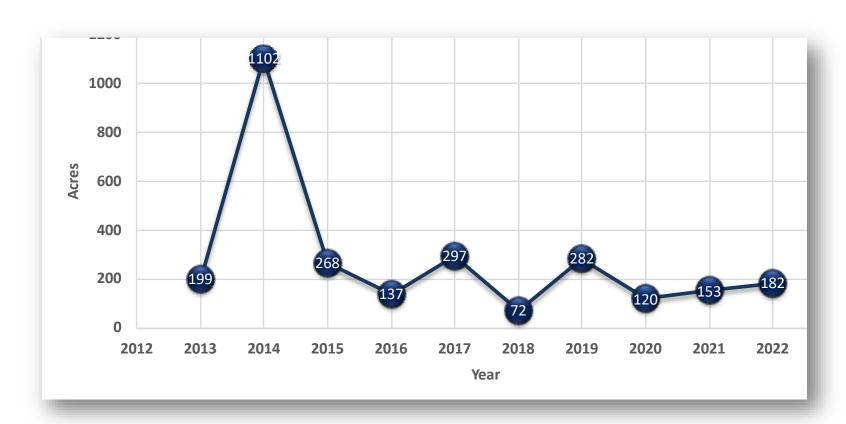




Residential Development 10-Year Trend



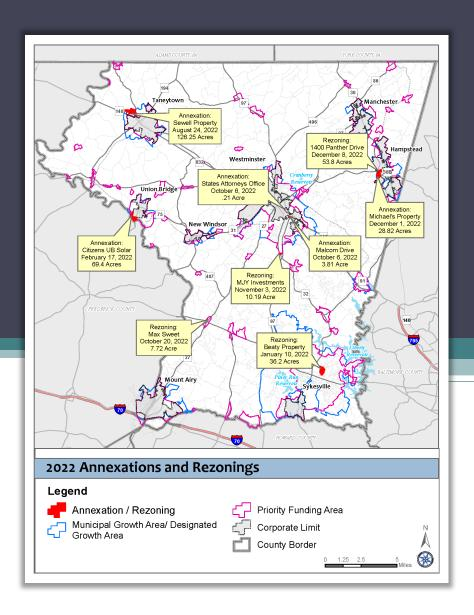
Non-residential Development 10-Year Trend



There were 5 annexations and 4 rezonings.

Zoning Map Amendments

Pages 19-21 Tables 5 & 6 Map 11 (p. 21)



Zoning Text Amendments, Amendments to PFA Boundaries, New Schools, Transportation, APFO, Park Facilities

Pages 22 - 30

Table 7

Zoning Text Amendments (pp.22 - 24)

County Revisions made in 7 local ordinances affecting future development

- Chapter 158 Zoning
 - Revised the Purposes, Uses and Regulations in all the Residential Districts
 - Revised the Purposes, Uses and Regulations in the Agricultural and Conservation Districts
 - Made numerous modifications to the allowable uses, parking, signage, subdivision, and bulk requirements for business and industrial parks in the Commercial and Industrial Districts
 - Allowed for ground-mounted solar development in the Employment Campus District
 - Added, modified, and deleted certain definitions for all Districts
 - Revised the process for administrative adjustments for the Zoning Administrator

Chapter 155 Development and Subdivision of Land

- Added key items to the Definitions section
- Eliminated the calculation of density in a cluster subdivision based on a conventional plan and added minimum lot sizes
- Restricted development on Agricultural Remaining Portions
- Moved parking requirements to Chapter 158
- Retired the Development Review Manual and absorbed applicable sections of the Manual into the Code and website
- Reconfigured Chapter 155 to streamline layout and revised text throughout for clarity and predictability

Zoning Text Amendments, Amendments to PFA Boundaries, New Schools, Transportation, APFO, Park Facilities (pp.22-30)

Zoning Text Amendments Revised local ordinances affecting future development	 County (7) Hamstead (1) Mount Airy (4) New Windsor (1) Sykesville (1) Taneytown (2) Union Bridge (2) Westminster (1)
PFA Boundaries	No Change
Schools	The 89,690 square foot Carroll County Career & Technology Center was constructed and opened
Roads	Changes to Roadway Network primarily system maintenance and local in nature (Table 7 pp. 26-27)
APFO	No change
Parks Made changes or additions to parks	 County Hampstead New Windsor Taneytown Westminster

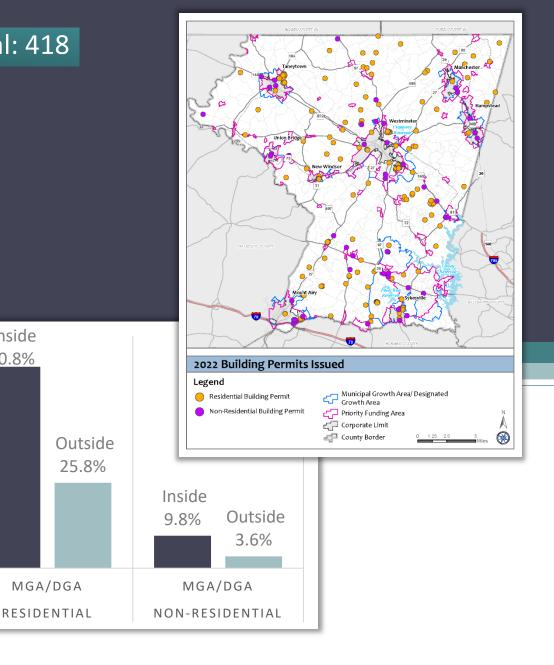
Total: 418

Inside 60.8%

Building **Permits** Issued

Pages 38 – 39 Table 16

Map 13 (p. 39)



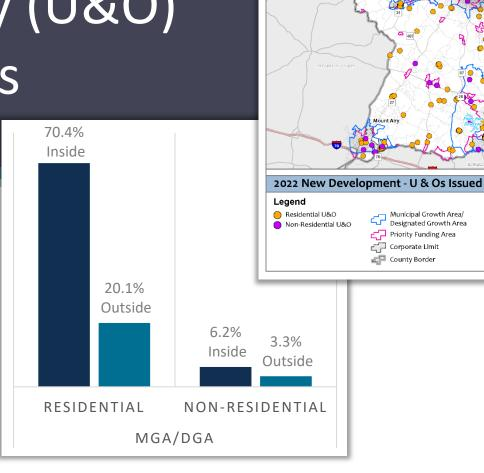
Total: 578 (new construction)

New Use & Occupancy (U&O) Certificates

Issued

Pages 40 – 42 Tables 17 & 18 Map 14 (p. 42)

Table 17 – Carroll County No 2022							
Election District / Municipality	Apartment	Residential	Residential Improvement	8			
ED 1	0	0	25				
Taneytown	0	156	83				
Mount Airy*	0	2-					



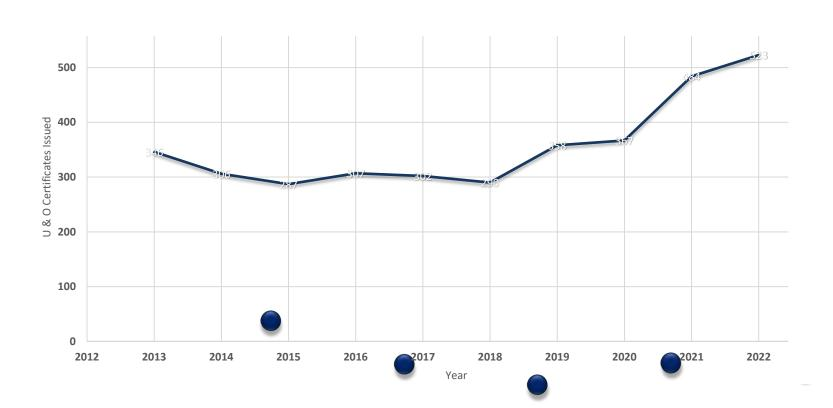
Taneytown

Municipal Growth Area/ Designated Growth Area

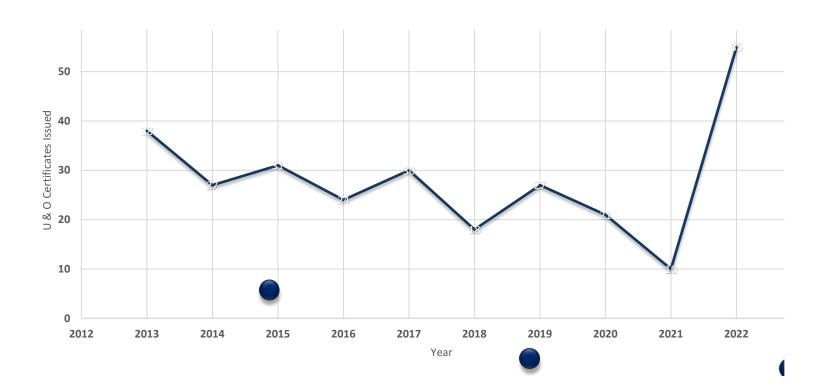
Priority Funding Area Corporate Limit

County Border

Residential U&O Certificates Countywide 10-Year Trend



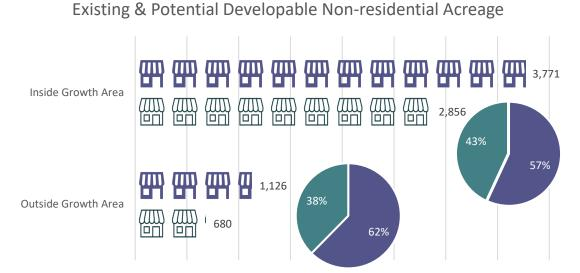
Non-residential U&O Certificates Countywide 10-Year Trend



Development Capacity Analysis

Pages 44 – 48
Tables 20 – 24
Maps 15 & 16
also referred to asBuildable Land Inventory
(BLI)

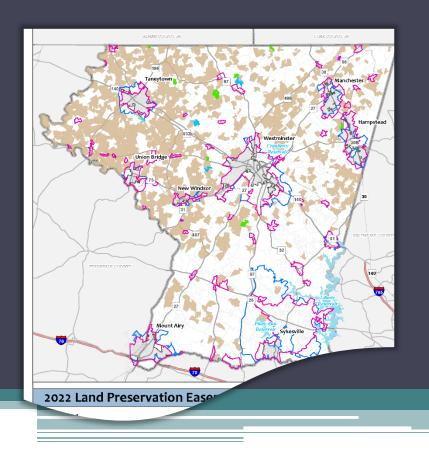




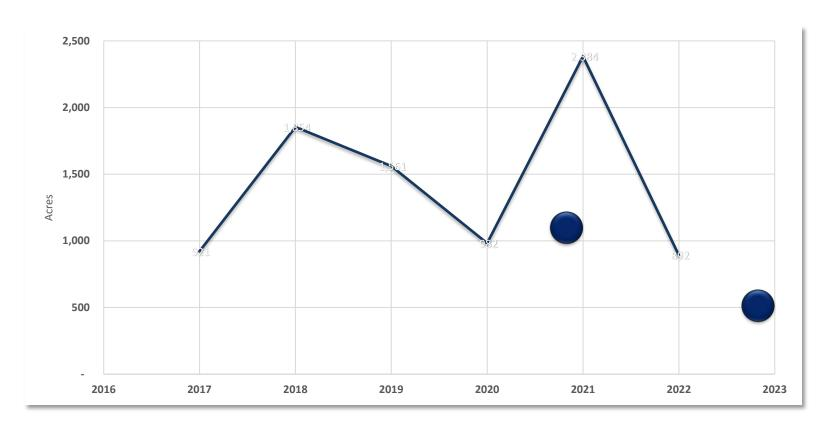
Agricultural Land Preservation

Pages 49 – 50 Tables 25 & 26 Map 17 (p. 50)

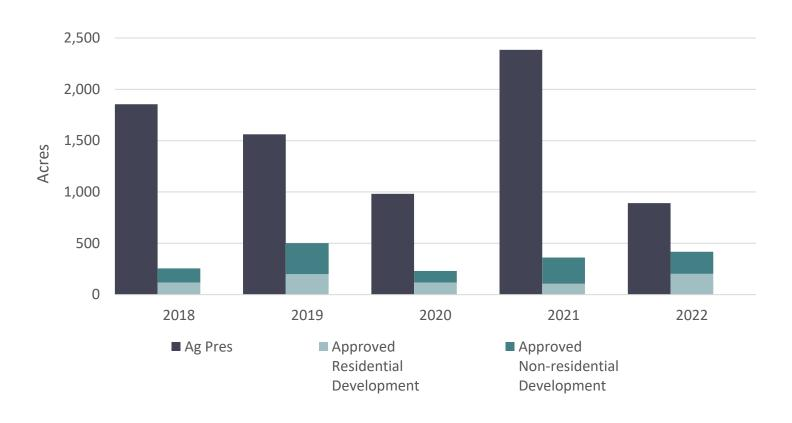
- 892 acres
- 14 farms
- \$7,067,112 for FY22
 (59% were County funds)
- Total of 77,487 acres for Agriculture Use (77.5% of 100,000-acre goal)



Agricultural Land Preservation 5-Year Trend



Approved Development 2018-2022



Final report actions-

- All eight Municipalities certified their information before sending it to the County
- County Planning Commission Certification July 20
- Emailed Final Report to Maryland Department of Planning and municipalities—June 23
- Posted on Planning Website
- Distribute hardcopies to municipalities

Questions?

